THE GRAND CANON

A Worldwide Bibliography

of the

Grand Canyon *and* Lower Colorado River Regions in the United States and Mexico

16th to 21st Centuries

Volume 1, Part B: Bibliography FIFTH EDITION

111,000 CATEGORIZED AND AUGMENTED CITATIONS FOR PUBLICATIONS FROM AROUND THE WORLD IN 115 LANGUAGES

Earle E. Spamer

RAVEN'S PERCH MEDIA • 2025



A Raven's Perch Digital Production



BIBLIOGRAPHICAL AND HISTORICAL RESOURCES ON THE GRAND CANYON AND LOWER COLORADO RIVER REGIONS OF THE UNITED STATES AND MEXICO

THE GRAND CANON : A WORLDWIDE BIBLIOGRAPHY OF THE GRAND CANYON AND LOWER COLORADO RIVER REGIONS IN THE UNITED STATES AND MEXICO, 16th TO 21st CENTURIES Volume 1, Part B: Bibliography CATALOGERS NOTE canon : a standard or essential list of works

The Grand Canon not The Grand Canyon

© 2025 Earle E. Spamer

Fifth Edition

HYPERLINKS IN <u>THIS EXTRACTED FILE</u> ARE FUNCTIONAL ONLY FOR URLS THAT MAY DIRECT TO EXTERNAL SOURCES ON THE WEB, AND TO ANY LINKED LOCATIONS THAT MAY BE WITHIN THIS EXTRACT. HYPERLINKS TO LOCATIONS THAT MAY BE IN OTHER PARTS OF THE GRAND CANON ARE NOT FUNCTIONAL.

THIS EXTRACT IS FOR NON-COMMERCIAL, ADMINISTRATIVE, AND SCHOLARLY USES

REPRODUCTION AND FAIR USE • No commercial or for-profit use of this work, in whole or in part, is allowed without the author's permission. Not-for-profit organizations, educational institutions, government agencies, and Indigenous communities may with credit extract from this work for purposes of resource management and interpretation, education, and public outreach; they also may download the entire document for cataloging and inclusion in their digital products collections, and they may freely allow users to copy this document for their use if it does not violate either the conditions given here or specific limits of copyright law that may not be waived by this fair-use statement. Reuse of this work, in whole or in part, for any purpose, must cite author, title, publisher, and notice of copyright. Academic or other individual researchers may copy selections for personal reference and may quote from this work following best practices of acknowledgment in scholastic research.

Replication of the entire document is permitted in order to ensure preservation or to migrate to different software, or medium not now in existence, when the technology to use the original digital copy is unsupported, inadequate, or obsolete. Documentary copies of this work in a non-digital medium are permitted for reference use or to preempt the loss of the work due to technological change that may no longer permit this work to be accessed by the means for which it was originally designed.

This statement does not supersede copyrights held by the original sources of items cited or quoted in this work.

THE GRAND CANON

A WORLDWIDE BIBLIOGRAPHY OF THE GRAND CANYON AND LOWER COLORADO RIVER REGIONS IN THE UNITED STATES AND MEXICO

BIBLIOGRAPHIES, INDICES, AND COMPARABLE PUBLICATIONS FOR THE GRAND CANYON AND LOWER COLORADO RIVER REGIONS

Bibliographies, indices, annotated catalogs, special reading lists, and related works that include the Grand Canyon or the lower Colorado River region

PART 1. BIBLIOGRAPHICAL PUBLICATIONS FOR THE GRAND CANYON AND LOWER COLORADO RIVER REGIONS

OVERVIEW. The citations given here relate directly to the Grand Canyon and lower Colorado River, or which include sufficient references on the region to make them a valuable contemporary resource. Some works may extend their coverage beyond the limits defined by THE GRAND CANON.

THE <u>APPENDIX TO PART 1</u> LISTS THE CONTENTS AND ARRANGEMENTS OF EARLIER EDITIONS OF THIS BIBLIOGRAPHY

PART 1. BIBLIOGRAPHICAL PUBLICATIONS FOR THE GRAND CANYON AND LOWER COLORADO RIVER REGIONS

ANONYMOUS

DATED PUBLICATIONS, GROUPED BY YEAR

1903	1.257	[Grand Canyon reading list.] San Francisco Public Library, Monthly Bulletin, (May):. [Cited from notice in The Library Journal, (June 1903): 321.]
1919	1.259	Bibliography of books, government reports, and magazine articles on Grand Canyon National Park. <i>From:</i> Report of the Director of the National Park Service. <i>In: Reports of the U.S. Department of the Interior for the fiscal year ended June 30, 1919. Volume I.</i> Washington, D.C.: U.S. Government Printing Office, pp. 1256-1260. (<i>As part of</i> Appendix E of volume, "Bibliographies".)
1919	1.327	Bibliography of books, government reports, and magazine articles on Grand Canyon National Park. <i>In: U.S. National Park Service, 3rd Annual Report</i> , pp. 342-346. [Same as ITEM NO. 1.259.]
1922	1.1	Bibliography of books and principal magazine articles relating to Colorado River basin, arranged by subjects. <i>In:</i> Problems of Imperial Valley and vicinity; letter from the Secretary of the Interior transmitting pursuant to law a report by the Director of the Reclamation Service on problems of Imperial Valley and vicinity with respect to irrigation from the Colorado River. <i>U.S. 67th Congress, 2nd Session, Senate Document 142</i> , pp. 223-233.
1948	1.325	Appendix 702. Construction of Hoover Dam: Representative technical references. <i>In:</i> Wilbur, Ray Lyman, and Ely, Northcutt, <i>The Hoover Dam documents.</i> 1948. Second edition of "The Hoover Dam Power and Water Contracts and Related Data" 1933. Washington, D.C.: U.S. Government Printing Office, pp. A259-A260. (Volume: U.S. 80th Congress, 2nd Session, House Document 717.)
1971	1.307	Index to road and river logs in Arizona. <i>Field Notes</i> (Arizona Bureau of Mines), 1(2) (June): 8-9.
2002	1.209	Editor's comment to "Wilderness, Motorized Rafts, and the Grand Canyon". <i>Boatman's Quarterly Review</i> , 15(3) (Fall): 31. [List of pertinent articles published in <i>Boatman's Quarterly Review</i> .]
2017	1.339	GTS Library and other useful resources. <i>Boatman's Quarterly Review</i> , 30(3) (Fall): 27. [Guides Training Seminar, Grand Canyon River Guides.]

PART 1. BIBLIOGRAPHICAL PUBLICATIONS FOR THE GRAND CANYON AND LOWER COLORADO RIVER REGIONS

A

Albertson, G. H.

1963	1.3	Geologic index to the publications of the United States Geological Survey and Hayden, King, Powell, and Wheeler Surveys. Denver: Geological Publishing Co., 112 pp.
Alliot, Hecto	or	
NO DATE	1.187	Bibliography of Arizona : being the record of literature collected by Joseph Amasa Munk, M.D., and donated by him to the Southwest Museum of Los Angeles, California. Mansfield Centre, Connecticut: Martino Publishing, 431 pp. [2000?] [Facsimile reprint of Alliot (1914, ITEM NO. 1.4).]
1914	1.4	Bibliography of Arizona : being the record of literature collected by Joseph Amasa Munk, M.D., and donated by him to the Southwest Museum of Los Angeles, California. Los Angeles: The Southwest Museum, 3rd ed. 431 pp. E CROSS-LISTINGS CITED» GCNHA Monograph 8: page xxvii
2010	1.335	Bibliography of Arizona : being the record of literature collected by Joseph Amasa Munk, M.D., and donated by him to the Southwest Museum of Los Angeles, California. [No place]: Nabu Press, 431 pp. [Facsimile reprint of Alliot (1914, ITEM NO. 1.4).] [An on-demand publication.]
2016	1.336	Bibliography of Arizona : being the record of literature collected by Joseph Amasa Munk, M.D., and donated by him to the Southwest Museum of Los Angeles, California. [No place]: Forgotten books, 431 pp. [Facsimile reprint of Alliot (1914, ITEM NO. 1.4).] [An on-demand publication.]
Ames, John	G.	
1905	1.5	Comprehensive index to the publications of the United States government, 1881- 1893. Volume 1. Washington, D.C.: U.S. Government Printing Office, 804 pp.
Anderson, A	nders H.	
1972	1.6	A bibliography of Arizona ornithology : annotated. Tucson: University of Arizona Press, 241 pp. E CROSS-LISTINGS CITED» GCNHA Monograph 8: page 4-10
Anderson 1	ohn O.: Ga	ston. Edwin W., Jr.: AND Lee, James W.

Anderson, John Q.; Gaston, Edwin W., Jr.; AND Lee, James W.

1980	1.7	(EDS.) Southwestern American literature : a bibliography. Chicago: Swallow Press,
		Inc., 445 pp.

PART 1. BIBLIOGRAPHICAL PUBLICATIONS FOR THE GRAND CANYON AND LOWER COLORADO RIVER REGIONS

Angulo, Gabriel		
NO DATE	1.367	Colonial Spanish sources for Indian ethnohistory at the Newberry Library. [No imprint], 285 pp.
Anthony, Jol	hn W.; Wi	Ison, Eldred D.; AND Moore, Richard T.
1953	1.8	Bibliography of the geology and mineral resources of Arizona, 1939-1952. Arizona Bureau of Mines and Mineral Technology, Bulletin 161, 62 pp. ≡ CROSS-LISTINGS CITED> GCNHA Monograph 2: pages 44, 83 CITED> GCNHA Monograph 8: page 3-14 FQ18:9
Arizona Stat	e College	
NO DATE	1.193	Arizoniana : Arizona State College, Special Collections. [Flagstaff, Arizona]: Arizona State College, [8] pp. [1960s.]
Arizona Stat	e Library /	Association, Children's Services Roundtable
1992	1.9	Arizona heritage: Bibliography of materials and directory of authors, illustrators and storytellers for teachers, librarians and parents. Arizona Humanities Council, 144 pp. (Printing courtesy of The Arizona Republic/The Phoenix Gazette.) [Cover title: Arizona heritage : a bibliography.]
Atencio, Ern	est	
1996	1.10	Havasupai traditional and historical use of the Grand Canyon village area : literature review and annotated bibliography. Report prepared for Grand Canyon/Havasupai Oral History Project, Grand Canyon National Park, 38 pp. + unpaginated appendices A-N.
		В
Back of Beyo	ond Books	, AND Walkabout Books
NO DATE	1.358	<i>Our national parks : books, photographs, and ephemera : Back of Beyond Books and Walkabout Books.</i> Moab, Utah: Back of Beyond Books; and Laguna Hills, California: Walkabout Books, 132 pp. [Copy received new in January 2019.] [Illustrated and annotated rare book catalogue. See "Grand Canyon", pp. 55-65.]

Bailey, G. E.

18931.300Books of reference on northwestern Arizona. In: Bailey, G. E., Report of the resources
of the land grant of the Atlantic & Pacific R. R. in Mohave County, Arizona, and
adjacent districts. Chicago: Atlantic & Pacific R. R. Co., Land Department (Rand
McNally and Co., Printers, Chicago), p. [32]. [Superficial citations.]

PART 1. BIBLIOGRAPHICAL PUBLICATIONS FOR THE GRAND CANYON AND LOWER COLORADO RIVER REGIONS

rett, Elle	en C.	
1957	1.422	Baja California, 1535-1936 : a bibliography of historical, geographical and scientific literature relating to the pennsula of Baja California and to the adjacent islands in th Gulf of California and the Pacific Ocean. Los Angeles: Bennett and Marshall, 284 pp
1967	1.423	Baja California : a bibliography of historical, geographical and scientific literature relating to the peninsula of Baja California and to the adjacent islands in the Gulf of California and the Pacific Ocean. 2, 1535-1964 : including a chronological index to books 1 and 2. Los Angeles: Westernlore Press, 250 pp. [For supplement, 1965-1966, see Silvera (1968).]
tlett, Ka	tharine	
1962	1.11	(COMPILER, WITH Judith Davis) A bibliography of articles in Museum Notes and Platea through Volume 31, ending April 1959. With lists of other museum publications: Bulletins, Ceramic Series, Reprint Series and Technical Series. Flagstaff: Northern Arizona Society of Science and Art, Inc., 36 pp. (Supplement to Plateau, 31.) ≡ CROSS-LISTINGS CITED» GCNHA Monograph 8: page xxvii
1978	1.12	Plateau index, volumes 32-48, July 1959-Spring 1978. Flagstaff, Arizona: Museum Northern Arizona Press, 58 pp. CROSS-LISTINGS CITED» GCNHA Monograph 8: page xxix

Bercaw, Louise O., AND Hannay, Annie M.

1938	1.279	(COMPILERS) Bibliography on land utilization, 1918-36. U.S. Department of
		Agriculture, Miscellaneous Publication 284, 1,508 pp. (Compiled "under the direction
		of Mary G. Lacy, Librarian, and in cooperation with the Land Utilization Division,
		Resettlement Administration".) [Arranged geographically.]

Bercaw, Louise O.; Hannay, Annie M.; AND Colvin, Esther M.

1934	1.280	(COMPILERS) Bibliography on land settlement; with particular reference to small
		holdings and subsistence homesteads. U.S. Department of Agriculture, Miscellaneous
		Publication 172, 492 pp. [Arranged geographically.]

Beristain de Souza, José Mariano

1816	1.409	Biblioteca Hispano-Americana Septentrional : ó catálogo y noticia de los literatos, que ó nacidos, ó educados, ó florecientes en la America Septentrional Española, han dado a luz algun escrito, ó lo han dexado preparado para la prensa. Tomo I? Que contiene las letras A. B. C. D. E. F. En México: Calle de Santo Domingo y Esquina de Tacuba, [vi], XVIII, [5], 540 pp. [In Spanish.]
1819	1.410	Biblioteca Hispano-Americana Septentrional : ó catálogo y noticia de los literatos, que ó nacidos, ó educados, ó florecientes en la America Septentrional Española, han dado a luz algun escrito, ó lo han dexado preparado para la prensa. Tomo II? Que contiene las letras G. H. I. J. K. L. M. N. O. P. Q. México:, 524 pp. [Volume 2 posthumously pubished, edited by J. R. Enriquez Trespalacios Beristain.] [In Spanish.]

PART 1. BIBLIOGRAPHICAL PUBLICATIONS FOR THE GRAND CANYON AND LOWER COLORADO RIVER REGIONS

1821	1.411	Biblioteca Hispano-Americana Septentrional : ó catálogo y noticia de los literatos, que ó nacidos, ó educados, ó florecientes en la America Septentrional Española, han dado a luz algun escrito, ó lo han dexado preparado para la prensa. Tomo III? Que contiene las letras R. S. T. V. U. X. Y. Z. [sic]. En México: Oficina de D. Alejandro Valdés, Calle de Santo Domingo, [iv], 366 pp. [Volume 3 posthumously pubished, edited by J. R. Enriquez Trespalacios Beristain.] [In Spanish.]
1883	1.412	<i>Biblioteca Hispano Americana Setentrional</i> [<i>sic</i>] por el Doctor D. Jose Mariano Beristain y Souza. Segunda edicion publicaia el presbitero Br. Fortino Hipolita Vera. Amecameca, México, Tipografía del Colegio Católico, 3 volumes, [xvi], XXIII, 476; 468; 321 [328] pp. [Whole title-pages of original eds. (1816, 1819, 1821) reproduced (reset), with "Septentrional" as published.] [In Spanish.]
1980	1.413	Biblioteca Hispanoamericana Septentrional. Jose Mariano Beristain de Souza (1816). [Tomo I.] México: Universidad Nacional Autónoma de México. (Instituto de Estudios y Documentos Historicos, A. C., Biblioteca del Claustro Serie Facsimilar, 1.] [In Spanish.]
1981	1.414	<i>Biblioteca Hispanoamericana Septentrional. Jose Mariano Beristain de Souza.</i> [Tomo II.] México: Universidad Nacional Autónoma de México. (Instituto de Estud [In Spanish.]ios y Documentos Historicos, A. C., Biblioteca del Claustro Serie Facsimilar, 2.]
1981	1.415	<i>Biblioteca Hispanoamericana Septentrional. Jose Mariano Beristain de Souza</i> [In Spanish.]. [Tomo III.] México: Universidad Nacional Autónoma de México. (Instituto de Estudios y Documentos Historicos, A. C., Biblioteca del Claustro Serie Facsimilar, 3.]

Berry, Kristin H.; Lyren, Lisa M.; Mack, Jeremy S.; Brand, L. Arriana; AND Wood, Dustin A.

2016	1.320	Desert tortoise annotated bibliography, 1991-2005. U.S. Geological Survey, Open-File
		<i>Report 2016-1023</i> , 312 pp.

Besterman, Theodore

1965	1.331	A world bibliography of bibliographies and of bibliographical catalogues, calendars, abstracts, digests, indexes, and the like. Volume I. A-D. Fourth edition : revised and greatly enlarged throughout. Lausanne: Societas Bibliographica, columns 1-1750. ["Fourth edition March 1965-1966" (title-page verso).] [See "Colorado river", column 1424. Cites Walsworth (1922, ITEM NO. 1.174), Hellman (1926, ITEM NO. 1.48; 1935, ITEM NO. 1.49), and Farquhar (1953, ITEM NO. 1.40).]
1965	1.332	A world bibliography of bibliographies and of bibliographical catalogues, calendars, abstracts, digests, indexes, and the like. Volume II. E-K. Fourth edition : revised and greatly enlarged throughout. Lausanne: Societas Bibliographica, columns 1761 [<i>sic</i>]-3352. ["Fourth edition March 1965-1966" (title-page verso).] [See "Grand canyon", column 2630. Cites Farquhar (1953, ITEM NO. 1.40).]

PART 1. BIBLIOGRAPHICAL PUBLICATIONS FOR THE GRAND CANYON AND LOWER COLORADO RIVER REGIONS

1982	1.13	Special Collections Library : a guide to the Special Collections. Northern Arizona University Libraries, Discovery Series, (18), 76 pp. <pre>cross-LISTINGS CITED> GCNHA Monograph 8: page xxvii </pre>
Boettcher,	Pat, AND Fe	errall, Eleanor
1972	1.350	Arizona in fact and fiction for the junior high school student. Mesa, Arizona: Powell Junior High School; and Tempe, Arizona: Arizona State University, University Library 40 pp.
Bolton, Hei	bert Eugen	e
1913	1.310	Guide to materials for the history of the United States in the principal archives of Mexico. <i>Carnegie Institution of Washington, Publication 163</i> , 553 pp.
Bowden, Cl	harles	
1975	1.293	The impact of energy development on water resources in arid lands; literature review and annotated bibliography. <i>Arid Lands Resource Information Paper 6</i> (University of Arizona, Office of Arid Lands Studies), 278 pp.
Bowers, Ja	nice E.	
1981	1.373	Local floras of Arizona: An annotated bibliography. <i>Madroño</i> , 28(4) (October): 193-209.
Brooks, Ric	chard H.; B	rooks, Shielagh; AND King, Joseph P.
1980	1.194	Lake Mead archeology; a bibliography. <i>In:</i> McClellan, Carole, Phillips, David A., Jr., and Belshaw, Mike, <i>Archeology of Lake Mead National Recreation Area: An assessment.</i> Tucson: Western Archaeological Center, pp. 185-188. (Volume: Publications in Anthropology, 9.)
Brown, Mat	thieu; Aum	ack, Ethan; AND Perla, Bianca
2001	1.214	(COMPILERS) <i>Ecological impacts of roads in the Greater Grand Canyon: An annotated bibliography.</i> [Flagstaff, Arizona]: Grand Canyon Trust, 39 pp.
3rownrigg,	Edwin Blak	(e
1978	1.278	Colonial Latin American manuscripts and transcripts in the Obadiah Rich Collection: A

1978 1.278 Colonial Latin American manuscripts and transcripts in the Obadiah Rich Collection: An inventory and index. [New York]: New York Public Library, and Readex Books, 159 pp. [See various items, but in particular (p. 62) Rich 63, "Pedro de Casteñeda de Nágara 'Relación de la jornada de Cíbola, donde se trata de equellos poblados, y ritos, y costumbres, la qual fue el año de 1540'; Sevilla, 1596. 1596 transcription of lost original". Compare also precise transcription of manuscript title-page with Castañeda (1596, ITEM NO. 2.1909 herein).]

PART 1. BIBLIOGRAPHICAL PUBLICATIONS FOR THE GRAND CANYON AND LOWER COLORADO RIVER REGIONS

[Broyles, Bill; Cox, Steve; Dinges, Bruce J.; Gonzales, Alfredo; Laird, W. David; Myers, Roger; Owens, James J.] 2012 1.303 Arizona 100: A centennial gathering of essential books on the Grand Canyon State. Journal of Arizona History, 53(2) (Summer): 111-220 [entire number]. [Annotation authors listed in alphabetical order. Serial edited by Bruce J. Dinges.] Calvo, Susanna S. 1982 1.251 Geothermal resources in Arizona: A bibliography. Arizona Bureau of Geology and Mineral Technology, Circular 23, 23 pp. (Arizona Bureau of Geology and Mineral Technology, Geological Survey Branch, Geothermal Group.) Carothers, Steven W.; Overturf, Jan H.; Tomko, Dennis S.; Wertheimer, Donald B.; Wilson, Winnifred; AND Johnson, R. Roy 1974 Preliminary report : history and bibliography of biological research in the Grand 1.242 Canyon region with emphasis on the riparian zone. [Flagstaff, Arizona]: Museum of Northern Arizona, for U.S. National Park Service, Western Region, San Francisco, 137 pp. (Contract No. NPS-PX821040040.) [Cover sheet: Preliminary report : biological research in the Grand Canyon Region.] [Cover sheet and title-page both indicate: "Prepublication Working Draft Not a Publication".] ■ CROSS-LISTINGS |CITED» GCNHA Monograph 2: page 87| |CITED» GCNHA Monograph 8: page 4-13 Casey, Hugh E. 1972 1.352 Salinity problems in arid lands irrigation : a literature review and selected bibliography. Tucson: University of Arizona, Office of Arid Lands Studies, for U.S. Department of the Interior, Office of Water Resources Research, Water Resources Scientific Information Center, Washington, D.C., 300 pp. (Arid Lands Resource Information Paper 1.) Cassidy, Dan [Cassidy, Daniel F.]

1.212 [COMPILER] A bibliography of books, periodicals, newspapers, and unpublished works.
 In: Dawson, Thomas F., The Grand Canyon : an article giving the credit of first traversing the Grand Canyon of the Colorado to James White, a Colorado gold prospector, who it is claimed made the voyage two years previous to the expedition under the direction of Maj. J. W. Powell in 1869. Phoenix: Five Quail Books, pp. [69]-[75]. [Appended to facsimile reprint of Dawson (1917) (see ITEM NO. 2.8541). Title taken from p. [76].]

PART 1. BIBLIOGRAPHICAL PUBLICATIONS FOR THE GRAND CANYON AND LOWER COLORADO RIVER REGIONS

2002	1.213	(COMPILER) A bibliography of books, periodicals, newspapers, and unpublished works with reference to James White. <i>In:</i> Dawson, Thomas F., <i>The Grand Canyon : an article giving the credit of first traversing the Grand Canyon of the Colorado to James White, a Colorado gold prospector, who it is claimed made the voyage two years previous to the expedition under the direction of Maj. J. W. Powell in 1869. Prescott, Arizona: Five Quail Books, 2nd printing [i.e., 2nd state], pp. [69]-[78]. [See also in "Addendum" (1 leaf, laid loose).] [Appended to 2002 facsimile reprint of Dawson (1917) (see ITEM NO. 2.9277). Bibliography expanded from the one that was included in the 1st printing. See also the entries for the two printings regarding the differences between them.]</i>
2003	1.220	Endnotes. <i>In:</i> Farquhar, Francis P., <i>The books of the Colorado River and the Grand Canyon : a selective bibliography</i> (ed., endnotes by Daniel F. Cassidy; expanded index by Richard D. Quartaroli). Flagstaff, Arizona: Fretwater Press, pp. 77-79.

Cassidy, Dan [Cassidy, Daniel F.], AND Cassidy, Diane

1995	1.14	Western Americana—The Grand Canyon of Arizona, the Colorado River, the Colorado Plateau. October 1995. Phoenix: Five Quail Books—West, [16] pp. [NOTE: Continues series begun by Dave Hellyer, Five Quail Books (see Hellyer).]
1996	1.15	Catalogue Ten : The Grand Cañon of the Colorado. Western Americana—Grand Canyon of Arizona—Colorado River—Colorado Plateau. Phoenix: Five Quail Books— West, 80 pp.
1996	1.16	Western Americana—The Grand Canyon of Arizona, the Colorado River, the Colorado Plateau. October 1996. Phoenix: Five Quail Books—West, [16] pp.
1997	1.17	Catalogue Eleven : Western Americana—Grand Canyon of Arizona, Colorado River, Colorado Plateau. Phoenix: Five Quail Books—West, 84 pp.
1997	1.18	Western Americana—The Grand Canyon of Arizona, the Colorado River, the Colorado Plateau. October 1997. Phoenix: Five Quail Books—West, [16] pp.
1998	1.19	Catalogue Twelve : Western Americana—Grand Canyon of Arizona, Colorado River, Colorado Plateau. Phoenix: Five Quail Books—West, 84 pp. [With "Errata" slip replacing listed-item no. 171, inserted.]
1998	1.20	Western Americana—The Grand Canyon of Arizona, the Colorado River, the Colorado Plateau. Summer 1998. Phoenix: Five Quail Books—West, [20] pp.
1998	1.21	Western Americana—The Grand Canyon of Arizona, the Colorado River, the Colorado Plateau. October 1998. Phoenix: Five Quail Books—West, [20] pp.
1998	1.22	December 1998. Western Americana: Grand Canyon Colorado River Colorado Plateau Native American. Phoenix: Five Quail Books—West, [8] pp. [Price list of books on consignment only; no annotations. Ellipses thus.]
1998	1.210	December 1998. Western Americana: Grand Canyon Colorado River Colorado Plateau Native American. Phoenix, Arizona: Five Quail Books—West, [8] pp. [Price list of books on consignment only; no annotations. Ellipses thus.]
1999	1.23	<i>Catalogue 13 : Western Americana—Grand Canyon of Arizona, Colorado River, Colorado Plateau.</i> Phoenix: Five Quail Books—West, 80 pp.

1999	1.24	March 1999. Western Americana: Grand Canyon Colorado River Colorado Plateau Native American. Phoenix: Five Quail Books—West, [8] pp. [Price list of books on consignment only; no annotations. Ellipses thus.]
1999	1.25	Summer 1999. Western Americana—the Grand Canyon of Arizona : the Colorado River : the Colorado Plateau. Phoenix, Five Quail Books—West, [16] pp.
1999	1.26	June 1999. Western Americana: Death Valley Canyonlands Mormon history Grand Canyon. Phoenix: Five Quail Books—West, [6] pp. [Price list of books on consignment; no annotations. Ellipses thus.]
1999	1.184	Catalogue 14 : Western Americana—Grand Canyon of Arizona—Colorado River— Colorado Plateau. Phoenix: Five Quail Books, 44 pp. [With slip laid in, "Just Released:" with listed-item no. 389 misnumbered (should be no. 390), 1 leaf, trimmed.] [NOTE: Name of business, Five Quail Books—West, here reverts to original name as that when owned by David Hellyer, Five Quail Books.]
2000	1.188	Catalogue 15 : Western Americana—Grand Canyon of Arizona—Colorado River— Colorado Plateau. Phoenix: Five Quail Books, 80 pp.
2000	1.192	Catalogue 16 : Western Americana—Grand Canyon of Arizona—Colorado River— Colorado Plateau. Phoenix: Five Quail Books, 56 pp. [Distributed with blue wraps. Also a second state, special limited reissue of this catalogue with cream-colored wraps conforming to earlier catalogues, distributed December 2000.]
2001	1.195	Catalogue 17 : Western Americana—Grand Canyon of Arizona—Colorado River— Colorado Plateau. Phoenix: Five Quail Books, 80 pp.
2001	1.197	Western Americana—The Grand Canyon of Arizona : the Colorado River : the Colorado Plateau. Fall 2001. Phoenix: Five Quail Books—West, [16] pp. [NOTE: Imprint with "—West" suffix in error. Also an unstated re-release with imprint corrected to "Five Quail Books" (see ITEM NO. 1.200).]
2001	1.200	Western Americana—The Grand Canyon of Arizona : the Colorado River : the Colorado Plateau. Fall 2001. Phoenix: Five Quail Books, [16] pp. [Imprint corrected.]
2002	1.204	Catalogue 18 : Western Americana—The Grand Canyon of Arizona, Colorado River : Colorado Plateau. Prescott, Arizona: Five Quail Books, 60 pp.
2003	1.211	Catalogue 19 : Western Americana—Grand Canyon of Arizona—Colorado River— Colorado Plateau. Prescott, Arizona: Five Quail Books, 84 pp.
2003	1.215	Summer 2003. Five Quail Books. Prescott, Arizona: Five Quail Books, [8] pp.
2003	1.217	November 2003 book list. Prescott, Arizona: Five Quail Books, [2] pp.
2004	1.224	Catalogue 20 : Western Americana—Grand Canyon of Arizona—Colorado River— Colorado Plateau. Prescott, Arizona: Five Quail Books, 72 pp. ("2/2004".)
2004	1.225	Catalogue 21 : Western Americana—Grand Canyon of Arizona—Colorado River— Colorado Plateau—Native American and archaeology. Prescott, Arizona: Five Quail Books, 83 pp. [Paginated with recto of leaf 1 unnumbered, verso as p. 1; pagination continues thus, in "reverse", throughout. "10/2004".]
2005	1.231	Catalogue 22 : Western Americana—Grand Canyon of Arizona—Colorado River— Colorado Plateau. Prescott, Arizona: Five Quail Books, 71 pp. [Paginated with recto

PART 1. BIBLIOGRAPHICAL PUBLICATIONS FOR THE GRAND CANYON AND LOWER COLORADO RIVER REGIONS

of leaf 1 unnumbered, verso as p. 1; pagination continues thus, in "reverse", throughout. "04/2005". Accompanied in original mailing by 1.232 "Addendum to Catalogue 22", [4] pp.]

- 2005 1.232 Addendum to Catalogue 22. [Accompanying *Western Americana—Grand Canyon of Arizona—Colorado River—Colorado Plateau. Catalogue 22*]. Prescott, Arizona: Five Quail Books, [4] pp.
- 2005 1.233 November 2005 book list. Prescott, Arizona: Five Quail Books, 8 pp.
- 20061.234Catalogue 23. Prescott, Arizona: Five Quail Books, 75 pp. Accompanied by 1.235"Addendum to Catalog 23", 2 pp. [Pagination of catalogue begins on leaf 1 verso.]
- 2006 1.235 Addendum to Catalog 23. [Accompanying *Catalogue 23*.] Prescott, Arizona: Five Quail Books, 2 pp.
- 2007 1.237 Catalogue 24—Volume One. Grand Canyon, Colorado River, Western Americana, Native American. Prescott, Arizona: Five Quail Books, 67 pp. [Accompanied by Catalogue 24 Supplement, U.S. Geological Survey Publications, 8pp.; Catalogue 24 Supplement, Water-Related and USGS Water-Supply Papers, 4 pp.] [Pagination of Catalogue 24 begins on leaf 1 verso.]
- 2007 1.238 Catalog 24 Supplement : U.S. Geological Survey Publications. [Accompanying Catalogue 24—Volume One. Grand Canyon, Colorado River, Western Americana, Native American.] Prescott, Arizona: Five Quail Books, 8pp.
- 2007
 1.239
 Catalog 24 Supplement : water-related and USGS Water-Supply Papers.

 [Accompanying Catalogue 24—Volume One. Grand Canyon, Colorado River, Western Americana, Native American.]
 Prescott, Arizona: Five Quail Books, 4pp.
- 2007 1.275 Catalogue 24—Volume Two : Grand Canyon, Colorado River, Western Americana, Native American. Prescott, Arizona: Five Quail Books, 63 pp. [pagination begins on leaf 1 verso]. [NOTE: This catalog includes an offering (FQ24/2:1204) for the set of Five Quail Books Catalogues 1 through 18.]
- 2008
 1.268
 Catalogue 25 : Grand Canyon, Colorado River, western Americana, Native American. (From the Five Quail book collection.) Prescott, Arizona: Five Quail Books, 16 pp.
- 2009 1.249 *Catalogue 26 : Grand Canyon, Colorado River, western Americana, Native American.* Prescott, Arizona: Five Quail Books, 20 pp.
- 2009 1.252 *Catalogue 27 : Grand Canyon, Colorado River, western Americana, Native American.* Prescott, Arizona: Five Quail Books, 24 pp.
- 2010 1.261 *Catalogue 28 : Grand Canyon, Colorado River, The West, Native American.* Prescott, Arizona: Five Quail Books, 28 pp.
- 2010 1.262 *Catalogue 29 : The West, Grand Canyon, Colorado River, Native American.* Prescott, Arizona: Five Quail Books, 28 pp.
- 2011 1.264 *Catalogue 30 : Grand Canyon, Colorado River and the West.* Prescott, Arizona: Five Quail Books, 44 pp. [Accompanied by flyer, "Trail Guides, River guides, Paperbacks", 2 pp.]

PART 1. BIBLIOGRAPHICAL PUBLICATIONS FOR THE GRAND CANYON AND LOWER COLORADO RIVER REGIONS

2011	1.271	Catalogue 31 : Grand Canyon, Arizona and the West : from the Five Quail Collection. Prescott, Arizona: Five Quail Books, 11 pp. [pagination begins inside front wrap, and includes rear wrap].
2012	1.282	<i>Catalog 32 : Grand Canyon, Arizona and the West : from the Five Quail Collection.</i> Prescott, Arizona: Five Quail Books, 39 pp. [pagination begins inside front wrap, and includes rear wrap].
2012	1.287	Christmas-time specials: Grand Canyon and Colorado Plateau. Prescott, Arizona: Five Quail Books, 6 pp.
2012	1.288	Christmas-time specials: River running, hiking and off-road. Prescott, Arizona: Five Quail Books, [2] pp.

Chapman, Charles E.

1919	1.286	Catalogue of materials in the Archivo General de Indias for the history of the Pacific
		coast and the American Southwest. Berkeley: University of California Press, 755 pp.
		[The catalogue is chronological. See the volume's index for numerous items that
		pertain to the Colorado River and individuals' names.]

Cheslak, Edward, AND Carpenter, Jeanette

1990 1.328 Compilation report on the effects of reservoir releases on downstream ecosystems. (Sharon G. Campbell, ed.) Denver: U.S. Bureau of Reclamation, 107 pp. (REC-ERC-90-1.) [See "Lower Colorado Region" (pp. 61-67), which is the hydrological Lower Colorado River Basin that includes Grand Canyon as well as the region of the lower Colorado to Mexico.] [This is principally a selected bibliography on water quality and aquatic ecology.]

Choncoff, Mary

1976	1.281	(COMPILER) Arizona in 16mm films, 8 mm films, filmloops, filmstrips, slides, transparencies, cassettes, records, photos, prints, posters, charts, study prints, maps, flags, book returns, bookmarks, foods, microfilm, place mats, relief model kits, stereo picture reels. Phoenix: Arizona Department of Education, 90 pp. (ED 119 938. RC 009 087. ("Entries are derived from materials developed principally during the 1960's and 1970's.") [Title from title-page; ellipsis is part of title. Cover sheet (typographically artistic): Arizona in filmstrips posters flags study prints cassettes records transparencies charts photographs films filmloops filmstrips maps transparencies cassettes flags film loops records maps films study prints cassettes filmloops films study prints maps charts posters films photographs transparencies records photographs charts flags records maps posters transparencies study prints.]
1978	1.27	(COMPILER) Arizona in books for children. Phoenix: Arizona Department of Education, 76 pp. [Xerographically produced, bound with a surplus cover from Arizona Highways, which had been provided for the purpose by Arizona Highways to the Arizona Department of Education (<i>teste</i> David Laird, 1995).]

PART 1. BIBLIOGRAPHICAL PUBLICATIONS FOR THE GRAND CANYON AND LOWER COLORADO RIVER REGIONS

Clark, Alvan W.

	1.333	(COMPILER) Dams : a bibliography of books, periodicals, and society publications appearing from January 1924 through March 1936. Fort Belvoir, Virginia: The Engineer School, 256 pp. [See "BOULDER concrete gravity arch dam, completed in 1935, on Colorado river, Ariz[.]-Nev., for Boulder canyon irrigation project, height 730 ft., crest length 1180 ft.", pp. 101-117.]
1938	1.334	(COMPILER) Dams : a bibliography of books, periodicals, and society publications : supplement covering April 1936 through September 1938. Fort Belvoir, Virginia: The Engineer School, 110 pp. (variously paginated, and concurrently 10a-246b). [See "BOULDER DAM", pp. 41-46 (concurrently paginated 128a-128f); "IMPERIAL concrete slab-and-buttress dam, under construction, on Colorado river, Arizona, for diversion and desilting in connection with the Boulder Canyon project, height 45 ft., crest length 3,430 ft.", p. 63 (concurrently paginated 144a).]
Colley, Cha	rles C.	
1972	1.276	(COMPILER) Documents of southwestern history : a guide to the manuscript collections of the Arizona Historical Society. Tucson: Arizona Historical Society, 233 pp.
Cooper, E. I	Nathan; Ly	on, Donna K.; DeCook, K. James; Foster, Kennith E.; Lybeck, Lynn; Valencia, Mercy A.; Scherer, Charles R.; Dracup, John A.; Chan, Martin; AND Jacobsen, Nancy
Cooper, E. I 1976	Nathan; Ly	Mercy A.; Scherer, Charles R.; Dracup, John A.; Chan, Martin; AND Jacobsen,
-	1.354	 Mercy A.; Scherer, Charles R.; Dracup, John A.; Chan, Martin; AND Jacobsen, Nancy (COMPILERS, EDS.) Water resources research in the Lower Colorado River Basin, 1972-1976 : prepared for Bureau of Reclamation and the Office of Water Research and Technology, U.S. Department of the Interior, by the University of Arizona, University of California, Los Angeles, and the University of Nevada : August 1976. Las Vegas: University of Nevada System, Desert Research Institute, 186 pp. ("Current and recent research (1972-1976) concerning water resources in the Lower Colorado River Basin is abstracted and compiled into a bibliography. Data were gathered by contacting research personnel and requesting information via questionnaire. The report is indexed by principal investigator, keyword and funding source. In addition, the project descriptions are contained in a computerized data file and easily accessed by contacting the Office of Arid Lands Studies, University of Arizona, Tucson, AZ. The information can be retrieved by keyword, principal investigator, state, funding source
1976	1.354	 Mercy A.; Scherer, Charles R.; Dracup, John A.; Chan, Martin; AND Jacobsen, Nancy (COMPILERS, EDS.) Water resources research in the Lower Colorado River Basin, 1972-1976 : prepared for Bureau of Reclamation and the Office of Water Research and Technology, U.S. Department of the Interior, by the University of Arizona, University of California, Los Angeles, and the University of Nevada : August 1976. Las Vegas: University of Nevada System, Desert Research Institute, 186 pp. ("Current and recent research (1972-1976) concerning water resources in the Lower Colorado River Basin is abstracted and compiled into a bibliography. Data were gathered by contacting research personnel and requesting information via questionnaire. The report is indexed by principal investigator, keyword and funding source. In addition, the project descriptions are contained in a computerized data file and easily accessed by contacting the Office of Arid Lands Studies, University of Arizona, Tucson, AZ. The information can be retrieved by keyword, principal investigator, state, funding source

Cunningham, Bob, AND Row, A. Tracy

19861.342The Journal of Arizona History: A bibliography of articles published during the first
twenty-five years. Journal of Arizona History, 27(2) (Summer): 137-194.

		D
Dean, Riva		
1999	1.30	(COMPILER) Arizona Historical Society—Tucson. <i>In:</i> Grand Canyon and Colorado River collections. <i>ConservatioNews</i> (Arizona Paper and Photograph Conservation Group Newsletter), 19(2) (Spring): [4].
Dellenbaug	ıh, Frederic	k S.
1921	1.31	Travellers and explorers, 1846-1900. <i>In:</i> Trent, William Peterfield, Erskine, John, Sherman, Stuart P., and Van Doren, Carl (eds.), <i>The Cambridge history of American literature</i> . [Volume 3.] Later national literature: Part II. New York: G. P. Putnam's Sons, and Cambridge, England: University Press, pp. 131-170; and <i>bibliography</i> , pp. [681]-728.
1921	1.32	Books by American travellers and explorers from 1846 to 1900. Being Chapter XIV of the third volume of the Cambridge History of American Literature : with a bibliography. New York: G. P. Putnam's Sons, paginated 131-170, and bibliography, [681]-728. [Title-page dated 1920.] [Preprint or offprint. Wrapper text: "Travellers and Explorers, 1846-1900. Reprinted from The Cambridge History of American Literature, Volume III. New York. 1921." Bibliography bound with blank leaves interleaved with print leaves, presumably for autograph emendations.]
Dice, Jim		
2019	1.429	(COMPILER, ED.) <i>Anza-Borrego Desert State Park bibliography.</i> [No place]: University of California at Irvine, Steele/Burnand Anza-Borego Desert Research Center; and California State Parks, Colorado Desert District, Anza-Borrego Desert State Park, 118 pp. ("Revised 1/31/2019".)
Divale, Will	liam	
2000	1.370	(PREPARER) Focused ethnographic bibliography for the Standard Cross-Cultural Sample : from World Cultures : original author: Douglas R. White. [New York]: [City University of New York]. [See p. 104: "HRAF: NT14 SCCS#150 EA# 175 Nd3 Havasupai. G: 35ø50'N, 112øW. T: 1918.", which lists six publications.]
Dobyns, He	enry F., AND	Euler, Robert C.
1981	1.33	Indians of the Southwest: A critical bibliography. Bloomington, Indiana: Indiana University Press, for The Newberry Library, 153 pp. (The Newberry Library Center for the History of the American Indian Bibliographic Series.) <pre></pre>

PART 1. BIBLIOGRAPHICAL PUBLICATIONS FOR THE GRAND CANYON AND LOWER COLORADO RIVER REGIONS

Dockstader, Cornelia			
1936	1.34	Bibliography of books on the Southwest for pupils and teachers. Flagstaff: Arizona State Teachers College, 46 pp. E CROSS-LISTINGS GUIDON 184	
Dolcino, Chi	ara, and A	ndersen, Stephen O.	
1986	1.35	River valuation bibliography : a practitioner's guide to river valuation literature. [Privately distributed, copyright Stephen O. Andersen and Chiara Dolcino], 11 pp. [Dolcino: senior honors thesis, College of the Atlantic, Bar Harbor, Maine.]	

E

dward Ebe	erstadt and	Sons [firm]
1942	1.298	Apache-Land : history, exploration, travel, mines, Army life, Indians, development and settlement of Arizona : books, pamphlets and maps offered for sale by Edward Eberstadt and Sons. New York: Edward Eberstadt and Sons, 36 pp. (Catalogue No. 120.)
Edwards, E	verett E.	
1930	1.285	A bibliography of the history of agriculture in the United States. U.S. Department of

1.285	A bibliography of the history of agriculture in the United States. U.S. Department of
	Agriculture, Miscellaneous Publication 84, 307 pp. [See under "Federal, Regional, and
	State Projects Designed To Aid Agriculture": "Colorado River Project—Boulder Dam",
	pp. 233-234.]
	1.285

Ehrenberg, Ralph E.

19731.254(COMPILER) Geographical exploration and mapping in the 19th century : a survey of the
records in the National Archives. Washington, D.C.: U.S. National Archives and
Records Service, General Services Administration, 22 pp. (U.S. National Archives and
Records Service, Reference Information paper 66.)

Esparaza, René; Reséndiz, Rita; AND Embriz, Arnulfo

2000	1.340	Catálogo de mapas, planos, croquis e ilustraciones históricos de restitución y dotación
		de tierras y ampliación de ejidos del Archivo General Agrario. México: Registro
		Agrario Nacional, Archivo General Agrario, Centro de Investigaciones y Estudios
		Superiores en Antropología Social, 320 pp. [In Spanish.]

	Etulain, Richard W.			
1994	1.36	(ED., WITH Pat Devejian, Jon Hunner, and Jacqueline Etulain Partsch) The America. West in the twentieth century: a bibliography. Norman, Oklahoma, and London: University of Oklahoma Press, 456 pp.		
vermann,	Barton Wa	rren, AND Rutter, Cloud		
1895	1.37	The fishes of the Colorado basin. <i>U.S. Fish Commission, Bulletin</i> , 14: 473-486. [Includes an annotated "Bibliography of the ichthyology of the Colorado basin", pp. 476-480.]		
wan, Jose	ph			
1936	1.38	Bibliography of the botany of Arizona. American Midland Naturalist, 17(2): 430-454.		
		F		
ales, Susa	n L., AND F	Flake, Chad J.		
1989	1.39	(COMPILERS) <i>Mormons and Mormonism in U.S. Government documents: a bibliography.</i> Salt Lake City: University of Utah Press, 357 pp. [Includes Arizona Strip.]		
arquhar, I	Francis P.			
1953	1.40	Angeles: Glen Dawson, 75 pp. [600 copies.] ≡ CROSS-LISTINGS CITED» GCNHA Monograph 2: page 118 CITED» GCNHA Monograph 8: page xxvii FQ3:LMA-1 [follows no. 43] FQ5:61 FQ8:131 FQ9:185, 186 FQ10:100A, 100B FQ10A:22A FQ11:114A, 114B FQ11A:53 FQ12:170A FQ12B:68A FQ13:151A FQ13A:71A FQ14:42A FQ15:179A		
		FQ16:70A FQ17:139A FQ18:127 FQ19:203 FQ19A:23 FQ20:125 FQ21:84 FQ22:101A FQ23:123A FQ24/1:255A FQ30:107 FQ32:103A GUIDON 201 THOMAS 964		

PART 1. BIBLIOGRAPHICAL PUBLICATIONS FOR THE GRAND CANYON AND LOWER COLORADO RIVER REGIONS

2003	1.218	The books of the Colorado River and the Grand Canyon : a selective bibliography. (Ed., endnotes by Daniel F. Cassidy; expanded index by Richard D. Quartaroli.) Flagstaff, Arizona: Fretwater Press, 98 pp. [Reprint of Farquhar (1953, ITEM NO. 1.40), with endnotes and an expanded index. Text is reset but the page format, typography and binding reproduce that of Farquhar's original.] ["Reprinted 2003 by Five Quail Books, Prescott, Arizona, in cooperation with Fretwater Press, Flagstaff, Arizona" (from the copyright page). First available 31 January 2004. "Printing limited to 150 clothbound[,] 400 trade paper"; "50 [of the clothbound copies] signed and numbered, in slipcase with <i>The Books of the Grand Canyon, the Colorado River, the Green River and the Colorado Plateau</i> by Mike S. Ford" (p. [98]) [see ITEM NO. 1.219]. Actual printer's overruns (<i>fide</i> Brad Dimock, publisher): 51 slipcased, 114 clothbound, 407 paperbound.] [The slipcased set also included the pamphlet: Earle Spamer, <i>The Colorado River By the Book : a Seldom Seen Confession</i> (Fretwater Press, Flagstaff, 8 pp.) (Spamer, 2003, ITEM NO. 2.9811).] a CROSS-LISTINGS FQ20:126A [hardbound], 126B [paperbound] FQ20:rear cover, notes limited slipcased set [sold out] FQ21:85 FQ22:101B [paperbound] FQ228:45 FQ23:123C [paperbound] FQ24/1:255C FQ24/2:1125 [slipcased set] FQ25:26 [slipcased set] FQ26:113 [paperbound] FQ29:49 [paperbound] FQ30:108 [hardbound], 109 [paperbound], 110 [slipcased set] FQ32:103B [hardbound], 103C [paperbound], 104 [slipcased set] THOMAS cites with Thomas 964
		■ REVIEWS AND NOTICES Drifter Smith, 2004, ITEM NO. 30.381

[Faulk, Odie B.]

NO DATE	1.42	Arizona people and places. Catalogue 5. Scottsdale, Arizona: Guidon Books.
		[1970s.]
		≡ CROSS-LISTINGS FQ7:74 FQ8:135

Ferguson, T. J., AND Lotenberg, Gail

19951.243Hopi ethnohistory and the Grand Canyon: Annotated bibliography for the Hopi Glen
Canyon Environmental Studies. Kykotsmovi, Arizona: Hopi Cultural Preservation
Office, Hopi Tribe, 275 pp.

Filby, P. William

1985	1.272	A bibliography of American county histories. Baltimore, Maryland: Genealogical Publishing Co., Inc., 449 pp. [See "Arizona", pp. 8-9.]	
Fitzgerald,	Carol		
2001	1.201	The Rivers of America : a descriptive bibliography : including biographies of the authors, illustrators, and editors. (Jean Fitzgerald, ed.) New Castle, Delaware: Oak Knoll Press, and Washington, D.C.: Center for the Book in the Library of Congress, 2 volumes, lxxvi, 901 pp. E REVIEWS AND NOTICES Lemerise, 2002, ITEM NO. 30.358	

PART 1. BIBLIOGRAPHICAL PUBLICATIONS FOR THE GRAND CANYON AND LOWER COLORADO RIVER REGIONS

Ford, Mike S.

Plateau, 1953-2003 : a selective bibliography 178 pp. [First available 31 January 2004. "P trade paper"; "50 [of the clothbound copies] 2003 reprint of <i>The Books of the Colorado Riv</i> Farquhar" (p. [178]); see ITEM NO. 1.218). Av Dimock, publisher): 51 slipcased, 117 clothbo set also included the pamphlet: Earle Spamer <i>Seldom Seen Confession</i> (Fretwater Press, Fla 2.9811).] [The page format, typography and Farquhar's original 1953 bibliography, which reprinting.] = CROSS-LISTINGS FQ20:139A [clothbound [notes limited slipcased set; sold out] F([paperbound] FQ22B:47 [paperbound] [paperbound] FQ24/2:1125 [slipcased s [paperbound] FQ28:52 [paperbound] F [hardbound], 113 [paperbound] FQ32:1 THOMAS 965 = REVIEWS AND NOTICES Drifter Smith, 2004 30.1377		 CROSS-LISTINGS FQ20:139A [clothbound], 139B [paperbound] FQ20:rear cover [notes limited slipcased set; sold out] FQ21:93 [paperbound] FQ22:106 [paperbound] FQ22B:47 [paperbound] FQ23:131 [paperbound] FQ24/1:278 [paperbound] FQ24/2:1125 [slipcased set] FQ25:26 [slipcased set] FQ26:118 [paperbound] FQ28:52 [paperbound] FQ30:110 [slipcased set], 112 [hardbound], 113 [paperbound] FQ32:104 [slipcased set], 109 [paperbound] THOMAS 965 REVIEWS AND NOTICES Drifter Smith, 2004, ITEM NO. 30.381; Miles, 2005, ITEM NO.
Fowler, Cat	herine S.	
1970	1.43	<i>Great Basin anthropology: A bibliography.</i> (Don D. Fowler, ed.) Reno, Nevada: University of Nevada System, Western Studies Center, 418 pp. (Social Sciences and Humanities Publication no. 5.)
Fraser, Jam	es H.	

1969	1.349	Indian mission printing in Arizona: An historical sketch and bibliography. Journal of
		Arizona History, 10(2) (Summer): 67-102.

Friedman, Jules D., AND Huffman, A. Curtis, Jr.

19981.44Appendix 2. Index of citations—selected references pertaining to geochronology and
tectonics of the Colorado Plateau. *In:* Friedman, Jules D., and Huffman, A. Curtis, Jr.
(coordinators), Laccolith complexes of southeastern Utah: Time of emplacement and
tectonic setting—workshop proceedings. *U.S. Geological Survey, Bulletin 2158*, pp.
265-292.

PART 1. BIBLIOGRAPHICAL PUBLICATIONS FOR THE GRAND CANYON AND LOWER COLORADO RIVER REGIONS



Gagnon, Stuart R.; Sears, Jonathan R. L.; Makuch, Joseph R.; Rossi, Cole G.; Nouwakpo, S. Kossi; Weltz, Mark A.; AND Frasier, Gary

2014 1.321 (COMPILERS) Salinity mobilization and transport: hydrologic and aeolian processes and remediation techniques for rangelands : a selected bibliography. U.S. Department of Agriculture, Agricultural Research Service, National Agricultural Library, Water Quality Information Center, Special Reference Brief Series, SRB 2014-01, 364 pp.

Garrison, Tom; Hale, Ruby; Polt, Annette; AND Willeto, Claudia

1992	1.45	(COMPILERS) Draft LCR bibliography : prepared for the Bureau of Reclamation Glen
		Canyon Environmental Studies. [Window Rock, Arizona]: Navajo Natural Heritage
		Program, Fish and Wildlife, as part of Cooperative Agreement no. 1-FC-40-10520, 98
		pp. [Little Colorado River basin.]

Geo-Heat Center

2004	1.297	(COMPILER) Geothermal publications list for Geopowering the West States of AK, AZ,
		CA, CO, HI, ID, KS, MT, NB, NV, NM, ND, OR, SD, TX, UT, WA and WY. Klamath Falls,
		Oregon: Oregon Institute of Technology, Geo-Heat Center, [145] pp.

Giannini Foundation of Agricultural Economics, Library

1941	1.315	(COMPILER) Agriculture in the Imperial Valley of California: A bibliography. [Berkeley,
		California]: Giannini Foundation of Agricultural Economics, Library, 14 pp.

Goelder, Charles R., AND Duea, Karen

19781.2Bibliography of travel/tourism studies in Arizona, Colorado, Nevada, New Mexico, and
Utah. Boulder, Colorado: Business Research Division, Graduate School of Business
Administration, University of Colorado, 22 pp. [Numerous variants of date and imprint
noted.]

Goodman, David M.

1969	1.46	Arizona odyssey : bibliographic adventures in nineteenth-century magazines. Tempe,			
		Arizona: Arizona Historical Foundation, 360 pp.			
	CROSS-LISTINGS CITED» GCNHA Monograph 2: page 118 CITED» GCNHA				
		Monograph 8: page xxvii FQ8:169 FQ9:223, 224 FQ10:140 FQ10A:26			
		FQ11:153A, 153B FQ13:185 FQ22:133 FQ23:152 FQ31:23 GUIDON 251			
		THOMAS 967			

PART 1. BIBLIOGRAPHICAL PUBLICATIONS FOR THE GRAND CANYON AND LOWER COLORADO RIVER REGIONS

Goodstein, J. R.; Kanamori, H.; AND Lee, W. H. K.

19801.295(EDS.) Seismology microfiche publications from the Caltech Archives. Seismological
Society of America, Bulletin, 70(2): 657-658. [Brief finding aid. Noted: "Station
Clock Corrections" for El Centro and Rio Hardy.]

Goodwin, Katherine R.

19981.216Cartobibliography. In: Reinhartz, Dennis, and Saxon, Gerald D. (eds.), The mapping
of the entradas into the greater Southwest. Norman, Oklahoma: University of
Oklahoma Press, pp. 207-216.

Goulet, C. T., AND LaGory, K. E.

20091.255Annotated bibliography for the humpback chub (Gila cypha) with emphasis on the
Grand Canyon population. Argonne, Illinois: Environmental Science Division, Argonne
National Laboratory, for Western Area Power Administration, Colorado River Storage
Project Management Center, Salt Lake City, Utah, 236 pp. (ANL/EVS/R-09/2.)

Grimmer, Anne

1994	1.258	(COMPILER) Historic building interiors : an annotated bibliography. Volumes I and II.
		Washington, D.C.: U.S. National Park Service, Cultural Resources, Preservation
		Assistance Division, 57 pp. [See p. 44, citation of Mary Colter: Builder Upon the Red
		Earth, by Virginia L. Grattan.]

Grosscup, Gordon L.

1957	1.319	A bibliography of Nevada archaeology.	University of California Archaeological Survey,
		<i>Report 36</i> , 55 pp.	

Guidon Books [Cohen, Aaron, AND Cohen, Ruth]

1969 1.47 The Colorado River, people and places : a catalog of books, pamphlets, maps and manuscripts. (Introduction by C. Gregory Crampton.) Scottsdale, Arizona: Guidon Books, 84 pp. [By Aaron Cohen and Ruth Cohen; fide Crampton's introduction. Introduction titled, "Books and the Colorado."] ≡ CROSS-LISTINGS |CITED» GCNHA Monograph 8: page xxvii| FQ12:216 FQ13:195 THOMAS 963

Н

Hammond, George P.

1972 1.283

(ED.) A guide to the manuscript collections of the Bancroft Library. Volume II. Manuscripts relating chiefly to Mexico and Central America. Berkeley and Los

PART 1. BIBLIOGRAPHICAL PUBLICATIONS FOR THE GRAND CANYON AND LOWER COLORADO RIVER REGIONS

Angeles: University of California Press, *for* The Bancroft Library, 294 pp. (Bancroft Library Publications, Bibliographical Series.)

1853	1.418	In box No. 3, marked "Major W. H. Emory, United States Topographical Engineers;
1033	1.410	maps and sketches of boundary between the United States Topographical Engineers, maps and sketches of boundary between the United States and Mexico, under the treaty of Guadalupe Hidalgo, from junction of Gila and Colorado rivers to Pacific coast." <i>In:</i> McClelland, Robert, Report of the Secretary of the Interior, In further compliance with a resolution of the Senate, certain papers in relation to the Mexica Boundary Commission. <i>U.S. 33rd Congress, Special Session, Senate Executive Document 6</i> , pp. 131-132. [Itemized list of maps and survey notes.]
arpman, D	avid A.	
2014	1.317	Economics and related literature—Glen and Grand Canyon; Colorado River Storage Project, Arizona. U.S. Bureau of Reclamation, Technical Memorandum EC 2014-01 25 pp.
larris, Eliza	beth	
1975	1.305	Bibliography of Imperial Valley and its environs. (John Polich, ed.) San Diego: Sar Diego State University Press, 152 pp. (San Diego State University, Regional Studie Series, Volume 1.) [Errata sheet, p. 152.]
larris, Rayn	nond C., AI	ND Trapp, Richard A.
1994	1.329	Comprehensive bibliography of uranium and radon in Arizona. Arizona Geological Survey, Open-File Report 94-25, 50 pp.
lasse, Adela	aide R.	
NO DATE	1.362	(COMPILER) Reports of explorations printed in the documents of the United States government (a contribution toward a bibliography). Washington, D.C.: U.S. Government Printing Office, 90 pp. (Printed by Central Book Co., Brooklyn, New York.) [After early 1960s.] [Facsimile reprint of Hasse (1899, ITEM NO. 1.301).]
1899	1.301	(COMPILER) Reports of explorations printed in the documents of the United States government (a contribution toward a bibliography). Washington, D.C.: U.S.

Hébert, John R., AND Mullan, Anthony P.

1999	1.405	The Luso-Hispanic world in maps : a selective guide to manuscript maps to 1900 in
		the collections of the Library of Congress. Washington, D.C.: Library of Congress, 282
		pp. [This resource is also online at <u>https://www.loc.gov/rr/geogmap/luso/</u> .]

PART 1. BIBLIOGRAPHICAL PUBLICATIONS FOR THE GRAND CANYON AND LOWER COLORADO RIVER REGIONS

Heizer, Robert F., AND Elsasser, Albert B.

1970	1.421	(COMPILERS; WITH C. William Clewlow, Jr.) A bibliography of California archaeology.
		University of California, Archaeological Research Facility, Contributions, (6) (May), 78
		pp.

Hellman, Florence S.

1926	1.48	List of references on the Colorado River and its tributaries. [Washington, D.C.]: Library of Congress, 28 pp. [Supplements Walsworth (1922, ITEM NO. 1.174).]
1935	1.49	The Colorado River, with special reference to the Boulder Dam. [Washington, D.C.]: Library of Congress, Division of Bibliography, 47 pp. [A later ed. of Hellman (1926, ITEM NO. 1.48).]

Hellyer, Dave [Hellyer, Clement David]

1987	1.50	Catalogue One : Grand Canyon of Arizona and the Colorado River. Spring Grove, Minnesota: Five Quail Books, [60] pp. ≡ CROSS-LISTINGS CITED» GCNHA Monograph 8: page xxvii FQ2:107 FQ3:179
1988	1.51	Catalogue Two : Western Americana—Colorado River—Grand Canyon—Explorations— Indians. Spring Grove, Minnesota: Five Quail Books, 60 pp. [With "Last-Minute Addendum", 1 p. insert.]
1988	1.52	Last-Minute Addendum. [INSERT IN] <i>Catalogue Two : Western Americana—Colorado River—Grand Canyon—Explorations—Indians.</i> Spring Grove, Minnesota: Five Quail Books, 1 p.
1989	1.53	Catalogue Three : Western Americana—Colorado River—Grand Canyon. Spring Grove, Minnesota: Five Quail Books, [60] pp.
1990	1.54	Catalogue Four : Western Americana—Colorado River—Grand Canyon. Spring Grove, Minnesota: Five Quail Books, 60 pp. = CROSS-LISTINGS CITED» GCNHA Monograph 8: page xxvii
1991	1.55	Catalogue Five : Western Americana : the Colorado River, the Grand Canyon of Arizona, the Colorado Plateau. Spring Grove, Minnesota: Five Quail Books, 60 pp. and covers. [January 1991.]
1991	1.56	Catalogue Five—Addenda. A potpourri of interesting river-canyon titles. Spring Grove, Minnesota: Five Quail Books, 4 pp. [Catalogue insert.] = CROSS-LISTINGS CITED» GCNHA Monograph 8: page xxix
1991	1.57	Mini-catalog 5-91: Southwestern Americana. Spring Grove, Minnesota: Five Quail Books. 16 pp. [May 1991.]

PART 1. BIBLIOGRAPHICAL PUBLICATIONS FOR THE GRAND CANYON AND LOWER COLORADO RIVER REGIONS

1992	1.58	Catalogue Six : Western Americana : the Colorado River, the Grand Canyon, the Colorado Plateau. Spring Grove, Minnesota: Five Quail Books, 60 pp. and covers.
1993	1.59	Catalogue Seven : Western Americana : the Grand Canyon of Arizona, the Colorado River, the Colorado Plateau. Spring Grove, Minnesota: Five Quail Books, 60 pp. [Erratum: Page 59, items UHQ-21 through UHQ-29 refer to Journal of Arizona History and should be listed as JAH-1 through JAH-9.]
1993	1.60	Catalogue Seven—late arrivals. Spring Grove, Minnesota: Five Quail Books, 6 pp.
1994	1.61	Catalogue Eight : Western Americana : the Grand Canyon of Arizona, the Colorado River, the Colorado Plateau. Spring Grove, Minnesota: Five Quail Books, 82 pp.
1994	1.62	Addenda to Catalogue Eight. Spring Grove, Minnesota: Five Quail Books, 8 pp.
1995	1.63	Catalogue Nine : Western Americana : the Grand Canyon of Arizona, the Colorado River, the Colorado Plateau. Spring Grove, Minnesota: Five Quail Books, 84 pp. [NOTE: Catalogue series continued by Five Quail Books—West; see Cassidy, Dan and Diane.]

Hill, Edward E.

1981	1.202	(COMPILER) Guide to records in the National Archives of the United States relating to
		American Indians. Washington, D.C.: National Archives and Records Service, General
		Services Administration, 467 pp.

Hinton, H. P.

1965	1.64	Arizona theses and dissertations, a preliminary checklist. Arizona and the West, 7
		(Autumn): 239-264.
		CROSS-LISTINGS CITED» GCNHA Monograph 8: page xxix

House, Dorothy A.

20021.294Robert C. Euler: a bibliography. In: Phillips, David A., Jr., and Ware, John A. (eds.),
Culture and environment in the American Southwest: Essays in honor of Robert C.
Euler. Phoenix: SWCA Environmental Consultants, Anthropological Research Paper 8.

Howard, Kathleen L., AND Weigle, Marta

19961.65Santa Fe Railway and Fred Harvey publications, 1892-1930: a selected checklist. In:
Weigle, Marta, and Babcock, Barbara A. (eds.), The Great Southwest of the Fred
Harvey Company and the Santa Fe Railway. Phoenix: The Heard Museum, pp. 219-
226.

Henry E. Huntington Library and Art Gallery

19791.66Guide to American historical manuscripts in the Huntington Library. San Marino,
California: Huntington Library and Art Gallery, 442 pp.

PART 1. BIBLIOGRAPHICAL PUBLICATIONS FOR THE GRAND CANYON AND LOWER COLORADO RIVER REGIONS

International Water Commission, American Section

1931	1.67	Selected classified list of references and sources relating to utilization of lower
		Colorado River. In: Report of the American Section of the International Water
		Commission, United States and Mexico. U.S. 71st Congress, 2nd Session, House
		Document 359, pp. 97-98.

I

Iverson, Peter

1976	1.68	<i>The Navajos: A critical bibliography.</i> Bloomington, Indiana: Indiana University Press, 64 pp. (The Newberry Library Center for the History of the American Indian Bibliographic Series.)
		■ CROSS-LISTINGS CITED» GCNHA Monograph 2: page 104 CITED» GCNHA Monograph 8: page 6-7 to 6-8 FQ19:287 FQ21:606 FQ22:174

J

Jackson, William Henry

1874	1.69	<pre>(PHOTOGRAPHER) Descriptive catalogue of the photographs of the United States Geological Survey of the Territories for the years 1869 to 1873, inclusive. U.S. Geological Survey of the Territories, Miscellaneous Publication 5, 83 pp.</pre>
1875	1.70	<pre>(PHOTOGRAPHER) Descriptive catalogue of the photographs of the United States Geological Survey of the Territories for the years 1869 to 1875, inclusive. U.S. Geological Survey of the Territories, Miscellaneous Publication 5, 2nd ed., 81 pp.</pre>
1875	1.71	(PHOTOGRAPHER) Catalogue of the photographs of the U.S. Geological and Geographical Survey of the Territories. Washington, D.C.: U.S. Government Printing Office, 51 pp. ≡ CROSS-LISTINGS CITED» GCNHA Monograph 2: page 118 CITED» GCNHA Monograph 8: page xxvii
1978	1.226	(PHOTOGRAPHER) <i>Descriptive catalogue of the photographs of the United States Geological Survey of the Territories.</i> Milwaukee: Q Press, 81 pp.

PART 1. BIBLIOGRAPHICAL PUBLICATIONS FOR THE GRAND CANYON AND LOWER COLORADO RIVER REGIONS

James, George Wharton

1900	1.299	Bibliography of the Grand Canyon region. In: James, George Wharton, In and around
		the Grand Canyon: The Grand Canyon of the Colorado River in Arizona. Boston: Little,
		Brown, and Co., pp. 339-341. [NOTE: This is the earliest published bibliography
		compiled specifically for the Grand Canyon region.]
		■ REVIEWS AND NOTICES Anonymous, 1901, ITEM NO. 30.1560

Jaussaud, Renée M.

Jefferson, George T., AND Remeika, Paul

1995 1.366 Selected bibliography of the western Salton Trough detachment and related subjects, Anza-Borrego Desert State Park, California : field trip guidebook and volume for the 1995 San Diego Association of Geologist's [sic] field trip to Anza-Borrego Desert State Park : Volume II. [No imprint], 88 pp. [Two volumes in one; for Volume I see Remeika and Sturz (1995, ITEM NO. 11.16910).]

Jenkins, Olaf P., AND Wilson, Eldred D.

1920	1.72	List of United States Geological Survey publications relating to Arizona. University of
		Arizona, Bulletin 104 (Geology Series, 1), 40 pp.
		■ CROSS-LISTINGS CITED» GCNHA Monograph 8: page 3-50 GUIDON 352

John Carter Brown Library

1958 1.450 The Mirror of the Indian : an exhibition of books and other source materials by Spanish, French, and English historians and colonists of North America from the 16th throughout the 18th century : with an address The American Indian: Incorrigible Individualist by Edmund S. Morgan. Providence, Rhode Island: The Associates of the John Carter Brown Library. (Printed by John Anderson: The Pickering Press, Philadelphia.) [See "The Southwest", pp. 26-32.]

Johns, Doug, AND Kruska, Dennis

2003 1.222 (COMPILERS) *Publications of Dawson's Book Shop : checklist.* (Foreword by Charles N. Johnson.) San Francisco: Johns' Western Gallery. (Bibliographical Expeditions in the West, 1.)

Jones, Benjamin E., AND Helland, Randolph O.

19261.73Preliminary index to river surveys made by the United States Geological Survey and
other agencies. U.S. Geological Survey, Water-Supply Paper 558, 108 pp. [See pp.
5-9.]

^{2000 1.189 (}COMPILER) Inventory of the records of the United States Geological Survey Record Group 57: In the National Archives. [1999.] *In:* Nelson, Clifford M. (ed.), Records and history of the United States Geological Survey. *U.S. Geological Survey, Circular 1179*, CD-ROM.

PART 1. BIBLIOGRAPHICAL PUBLICATIONS FOR THE GRAND CANYON AND LOWER COLORADO RIVER REGIONS

1948	1.74	Index to river surveys made by the United States Geological Survey and other
		agencies; revised to July 1, 1947. U.S. Geological Survey, Water-Supply Paper 995,
		145 pp. [See "Arizona", pp. 5-11; "California", pp. 12-23; "Nevada", pp. 65-67.]



Kelsay, Laura E.

1964	1.419	(COMPILER) List of cartographic records of the General Land Office (Record Group 49). Washington, D.C.: U.S. General Services Administration, National Archives and Records Service, The National Archives, 202 pp. [For details pertinent to the area embraced by this bibliography, see the Cartobibliography for more information relating to the citation of early maps herein (refer to Part 25 herein).]
1977	1.203	(COMPILER) Cartographic records of the Bureau of Indian Affairs. <i>National Archives and Records Service, Special List 13</i> , 187 pp.

Kimes, William F., AND Kimes, Maymie B.

1977	1.256	(COMPILERS, ANNOTATORS) John Muir : a reading bibliography. Palo Alto, California:
		William P. Wreden, 211 pp. [See therein citation nos. 217 (p. 88), 245 (p. 99), 314
		(pp. 136-137), 350 (pp. 142-143), 380-381 (pp. 151-152), 425 (p. 166).]

Kluckhohn, Clyde, AND Spencer, Katherine

1940	1.75	A bibliography of the Navaho Indians. New York: J. J. Augustin, 93 pp.
		CROSS-LISTINGS CITED» GCNHA Monograph 8: page 6-8

Koehler, David A., AND Thomas, Allan E.

2000	1.371	(COMPILERS) Managing for enhancement of riparian and wetland areas of the western United States: An annotated bibliography. <i>U.S. Forest Service, Rocky Mountain Research Station, General Technical Report RMRS-GTR-54</i> , 369 pp.
Kubly, Deni	nis	
1975	1.76	An annotated bibliography of limnologically related research on the Colorado River and its major tributaries in the region of Marble and Grand Canyons. Grand Canyon National Park, Colorado River Research Series, Contribution no. 9, under contract no. PO PX821041350, 27 pp. <pre></pre>

PART 1. BIBLIOGRAPHICAL PUBLICATIONS FOR THE GRAND CANYON AND LOWER COLORADO RIVER REGIONS

Küchler, A. W., AND McCormick, Jack

1971	1.77	(COMPILERS) Vegetation maps of North America (International Bibliography of
		Vegetation Maps [A. W. Küchler, ed.], Volume 1). Naarden: Anton W. Van Bekhoven,
		453 pp.

Kvasnicka, Robert M.

1992	1.78	(COMPILER) The Trans-Mississippi West, 1804-1912 : a guide to Federal records for the Territorial period. Part I: A guide to the records of the Department of State for the Territorial period. Washington, D.C.: U.S. National Archives and Records Administration, 140 pp.
1994	1.79	(COMPILER) The Trans-Mississippi West, 1804-1912 : a guide to Federal records for the Territorial period. Part II: A guide to the records of the Department of Justice for the Territorial period. Washington, D.C.: U.S. National Archives and Records Administration, 140 pp.
1996	1.80	(COMPILER) The Trans-Mississippi West, 1804-1912 : a guide to Federal records for the Territorial period. Part III: A guide to the records of the Department of Agriculture for the Territorial period. Washington, D.C.: U.S. National Archives and Records Administration, 398 pp.

L

Ladd, R. S.

1962	1.81	(COMPILER) Maps showing explorers' routes, trails and early roads in the United States : an annotated list. Washington, D.C.: Library of Congress, Map Division,
		Reference Department, 137 pp.
		CROSS-LISTINGS CITED» GCNHA Monograph 2: page 118 CITED» GCNHA
		Monograph 8: page xxvii

Laird, W. David

	1.82	Books of the Southwest : a critical checklist of current southwestern Americana. Tucson: Books West Southwest. [Published monthly. Various dates.]
1977	1.83	Hopi bibliography. Tucson: University of Arizona Press, 735 pp. ≡ CROSS-LISTINGS CITED» GCNHA Monograph 2: page 104 CITED» GCNHA Monograph 8: page 6-8 FQ11:236 FQ13:278 FQ14:85 FQ21:612

Landis, Christopher

2001 1.359 *A select bibliography for In Search of Eldorado: The Salton Sea.* [No imprint], 9 pp. (Copyright Christopher Landis, Fullerton, California.) [Prepared for the photographic

PART 1. BIBLIOGRAPHICAL PUBLICATIONS FOR THE GRAND CANYON AND LOWER COLORADO RIVER REGIONS

exhibit by Landis, "In Search of Eldorado: The Salton Sea", at the San Diego Historical Society Museum, 2001-2002.]

Landsward	Institute	
2011	1.284	Pathways. Arizona in graduate research : a selected bibliography of academic dissertations and theses on environmental, social and public policy issues 2001-2011. [Flagstaff, Arizona]: Landsward Institute, Northern Arizona University, 667 pp. ("These references and abstract[s] were obtained from the ProQuest database, 'Dissertations and Theses: Full Text".)
Lang, Walte	er B.	
1957	1.348	Annotated bibliography and index map of salt deposits in the United States. <i>U.S. Geological Survey, Bulletin 1019-J</i> , pp. 715-753. (Contributions to Bibliography of Mineral Resources.)
LaVoie, Jos	eph R., AND	McGarvin, Thomas G.
1981	1.306	Index to road logs and river logs in Arizona 1950-1980. Arizona Bureau of Geology and Mineral Technology, Circular 22, 14 pp. ≡ CROSS-LISTINGS CITED» GCNHA Monograph 8: page "3–Special Section 1–3"
Leeper, A.		
2006	1.248	The grandest canyon of them all. <i>Book Links</i> , 16(1): 32-34. [A listing of internet website links.]
LeGear, Cla	ra Egli	
1958	1.394	(COMPILER) A list of geographical atlases in the Library of Congress. Volume 5. Titles 5235-7623. With bibliographical notes (a continuation of four volumes by Philip Lee Phillips). Washington, D.C.: U.S. Library of Congress, xlvii, 666 pp. [NOTE: Continues the series of Phillips (1909-1920).]
1963	1.395	(COMPILER) A list of geographical atlases in the Library of Congress. Volume 6. Titles 7624-10254. With bibliographical notes (a continuation of four volumes by Philip Lee Phillips). Washington, D.C.: U.S. Library of Congress, Ixxii, 681 pp.
1973	1.396	(COMPILER) A list of geographical atlases in the Library of Congress. Volume 7. Titles 10255-18435. With bibliographical notes (a continuation of four volumes by Philip Lee Phillips). Washington, D.C.: U.S. Library of Congress, cxxx, 708 pp.
1974	1.397	(COMPILER) A list of geographical atlases in the Library of Congress. Volume 8. Index to Volume 7 (titles 10255-18435). (A continuation of four volumes by Philip Lee Phillips). Washington, D.C.: U.S. Library of Congress, v, 190 pp.
1992	1.398	(COMPILER) A list of geographical atlases in the Library of Congress. Volume 9. Comprehensive author list. Washington, D.C.: U.S. Library of Congress, xvi, 290 pp.

PART 1. BIBLIOGRAPHICAL PUBLICATIONS FOR THE GRAND CANYON AND LOWER COLORADO RIVER REGIONS

Leiby, John S., AND McFarlane, Larry A.

1986	1.84	Northern Arizona's historical economy : manuscript materials available at N.A.U.
		Special Collections. Northern Arizona University Libraries, and Center for Colorado
		Plateau Studies, 28 pp.
		CROSS-LISTINGS CITED» GCNHA Monograph 8: page xxvii

León Pinelo, Antonio

1738	1.369	Epitome de la bibliotheca oriental, y occidental, nautica, y geografica, de Don Antonio
		de Leon Pinelo, del Consejo de Su Mag. en la Casa de la Contratacion de Sevilla. y
		Coronista Maior de las Indias, añadido, y enmendado nuevamente, en que se
		contienen los escritores de las Indias occidentales, especialmente del Peru, Nueva-
		España, la Florida, el Dorado, Tierra-Firme, Paraguay, el Brasil, y viajes a ellas, ylos
		autores de navegacion, y sus materias, y sus apendices. Al Rey Nuestro Señor. Por
		mano de el Marques de Torre-Nueva. Tomo Segundo. Madrid: En la Oficina de
		Francisco Martinez Abad, [4] pp., columns 561-1191, followed by leaves 1192-1199,
		MCC-MCCXXXVIII. [WorldCat record indicates, "First published Madrid 1629 in 1 v.;
		enlarged and annotated by Andrés Gonzalez de Barcia, who 'had the bad taste,
		however, to translate all the titles into Spanish.' See Sabin's comments."] [See
		"Titulo IV. Historias de la Nueva-España. (columns 597-608); "Titulo V. Historias del
		Nuevo Mexico." (columns 607-612).] [In Spanish.]

Lewis, Caleb; Heckert, Andrew B.; AND Lucas, Spencer G.

2005	1.318	Bibliography of Arizona vertebrate paleontology. <i>In:</i> Heckert, Andrew B., and Lucas,
		Spencer G. (eds.), Vertebrate paleontology in Arizona. New Mexico Museum of
		Natural History and Science, Bulletin 29, pp. 167-209. [Bibliography by taxonomic
		groups; and a complete, unified bibliography.]

Los Angeles Bureau of Power and Light

19351.246Bibliography, Colorado River development : Metropolitan Water District Project, All-
American Canal. Los Angeles: Bureau of Power and Light. [With revisions through
March 30, 1938, 161 pp.]

Lowery, Woodbury

19121.375The Lowery Collection : a descriptive list of maps of the Spanish possessions within
the present limits of the United States, 1502-1820. (Ed., notes by Philip Lee Phillips.)
Washington, D.C.: U.S. Government Printing Office, 567 pp. [Holdings of U.S. Library
of Congress.]

Ludewig, Hermann E.

1858	1.291	The literature of American aboriginal languages. By Hermann E. Ludewig. With
		additions and corrections by Professor Wm. W. Turner. Edited by Nicolas Trübner.
		London: Trübner and Co., 258 [259] pp. (Trübner's Bibliotheca Glottica. I.)
		[Regarding Native American groups of the immediate Grand Canyon and lower
		Colorado River regions, see: "Cocopas", p. 51; "Mohavi, Moyave", p. 122; "Pueblo
		Indians (Zuñi, Keres)", pp. 154-155, 236; "Yumas", pp. 205-206.]

PART 1. BIBLIOGRAPHICAL PUBLICATIONS FOR THE GRAND CANYON AND LOWER COLORADO RIVER REGIONS

Lutrell, Este	lle	
1913	1.85	A bibliographical list of books, pamphlets and articles on Arizona in the University of Arizona Library. Tucson: University of Arizona, 60 pp. ["Grand Canyon" and "Colorado River" lists, see p. 37.] = CROSS-LISTINGS [CITED» GCNHA Monograph 8: page xxvii]
1916	1.86	(COMPILER) Bibliography of Arizona mining, metallurgy and geology. University of Arizona, Bulletin 23 (Economic Series, 7), 49 pp.
1949	1.87	Newspapers and periodicals of Arizona, 1859-1911. University of Arizona, General Bulletin 15, 123 pp. ≡ CROSS-LISTINGS FQ8:252 FQ19:378 FQ24/1:478 FQ27:48 GUIDON 418

M

Marsh, Paul C.

2001	1.199	(PRINCIPAL INVESTIGATOR) Bibliography for the big river fishes, Colorado River. Tempe,
		Arizona: Arizona State University, under contract to U.S. Geological Survey, Denver,
		Cooperative Agreement No. 00CRAG0004, Cooperative Project Award 0004CS0001.
		CD-ROM.

Mauss, Armand L., AND Franks, Jeffrey R.

1984	1.277	Comprehensive bibliography of social science literature on the Mormons. <i>Review of Religious Research</i> , 26(1) (September): 73-115.

Maxwell, Spencer

1991	1.88	Collecting Abbey : a check list of the first editions of Edward Abbey with approximate
		values and commentary. Santa Fe, New Mexico: Vinegar Tom Press, [22] pp.

McAllister, Lynne S.; Bryce, Sandra A.; Chapman, Shannon S.; AND Lattin, Peter D.

2006	1.313	(COMPILERS) Annotated bibliography of historical conditions in streams and rivers of
		the western United States. Washington, D.C.: U.S. Environmental Protection Agency,
		Office of Research and Development, National Health and Environmental Effects
		Laboratory, Environmental Monitoring and Assessment Program, 213 pp. (Contract
		EP-D-06-013.) (EPA/600/R-06/163.) [Title-page gives sources as: Dynamac
		Corporation, National Health and Environmental Effects Research Laboratory, Western
		Ecology Division, Corvallis, Oregon, for U.S. Environmental Protection Agency, Office
		of Research and Development, National Health and Environmental Effects Laboratory,
		Environmental Monitoring and Assessment Program.]

McKinley, L	aura	
1995	1.89	Zuni and the Grand Canyon : annotated bibliography : final. [No imprint] [Pueblo of Zuni, Heritage and Historic Preservation Office, Zuni, New Mexico], 262 pp.
1995	1.90	Zuni and the Grand Canyon: A selective annotated archaeological bibliography : final. [No imprint] [Pueblo of Zuni, Heritage and Historic Preservation Office, Zuni, New Mexico], 48 pp.
McLaughlin	, Glen	
1995	1.425	(WITH Nancy H. Mayo) The mapping of California as an island : an illustrated checklist. California Map Society, Occasional Paper 5, 134 [143] pp.
Meisel, Max	c	
1929	1.91	A bibliography of American natural history : the pioneer century, 1769-1865. The rôle played by the scientific societies : scientific journals : natural history museums and botanic gardens, state geological and natural history surveys, Federal exploring expeditions in the rise and progress of American botany, geology, mineralogy, paleontology and zoology. Volume III. The institutions founded or organized between 1845 and 1865. Bibliography of books. Chronological tables. Index of authors and institutions. Addenda to Volume I. Brooklyn, New York, New York: Premier Publishing Co., 749 pp.
Melton, Ma	rcia	
1989	1.92	On, Arizona! A reader's survey of the Grand Canyon State. [No place]: Arizona Humanities Council, 36 pp. ≡ CROSS-LISTINGS CITED» GCNHA Monograph 8: page xxix FQ19:417
Mendoza, A	lberto; Ga	rcía, Marisa R.; AND Pardo, Erik I.
2004	1.326	Air quality information catalogue for the Mexicali-Imperial Valley border region : draft final report : Mexicali-Imperial Valley Air Quality Modeling and Monitoring Program in support of LASPAU's Border Ozone Reduction and Air Quality Improvement Program. Monterrey, Nuevo León, México: Instituto Tecnológico y de Estudios Superiores de Monterrey, for LASPAU: Academic and Professional programs for the Americas, Cambridge, Massachusetts, 69 pp. + CD-ROM (containing most of the documents cited in the catalogue). [Catalogue is an annotated bibliography of selected gray- literature and published reports and other resources.] [Latin American Scholarship Program of American Universities, affiliated with Harvard University.]
Meyer, Vale	erie	
1990	1.93	(CONTRIBUTOR) [Grand Canyon National Park and Colorado River management plans.] <i>In:</i> Spamer, Earle E. (compiler), Bibliography of the Grand Canyon and the lower Colorado River; from 1540. <i>Grand Canyon Natural History Association, Monograph 8</i> , Part 4, Biology and ecology of the Grand Canyon region, pp. 4-9 to 4-30.

Mills, Todd 1980		
1980		
	1.347	Western manuscripts in the University of Arizona Library. <i>Arizona and the West</i> , 22(1) (Spring): 5-66.
Modelski, And	drew M.	
1975	1.374	(COMPILER) Railroad maps of the United States : a selective annotated bibliography of original 19th-century maps in the Geography and Map Division of the Library of Congress. Washington, D.C.: Library of Congress, 112 pp.
Moore, Diane	B., AND C	cole, Jane B.
2004	1.247	Arizona's local floras and plant lists: A bibliography with locations and maps. <i>Arizona-Nevada Academy of Science, Journal</i> , 37(1): 1-55 [entire number].
Moore, Richa	rd T., AND	Wilson, Eldred D.
1965	1.94	Bibliography of the geology and mineral resources of Arizona, 1848-1964. Arizona Bureau of Mines Bulletin 173. ≡ CROSS-LISTINGS FQ8:461
Munk, Joseph	n Amasa	
1900	1.95	Bibliography of Arizona books, pamphlets and periodicals in the library of Dr. J. A. Munk. Los Angeles: [privately printed], 28 pp.
1908	1.96	Arizona bibliography: a private collection of Arizoniana. Los Angeles: [privately printed], 2nd ed., 98 pp. [See also Alliot, Hector.]
1926	1.345	<i>Features of an Arizona library</i> . Los Angeles: Press of Times-Mirror Printing and Binding House, 55 pp. [Not a bibliography <i>per se</i> , but brief, narrative contextutal descriptions of selected volumes from Munk's library.]
Murdock, Geo	orge Peter	
1941	1.97	Ethnographic bibliography of North America. <i>Yale Anthropological Studies, Volume 1</i> , 168 pp. (Published for the Department of Anthropology, Yale University, by Yale University Press.)
1960	1.227	<i>Ethnographic bibliography of North America.</i> New Haven: Human Relations Hrea Files Press, 3rd ed., 395 pp.
Murdock, Geo	orge Peter	, AND O'Leary, Timothy J.
1975	1.228	<i>Ethnographic bibliography of North America. Volume 5: Plains and Southwest.</i> New Haven: Human Relations Hrea Files Press, 4th ed., 407 pp. (Behavior Science Books.)

		N
Nelson, Clif	fford M.	
2000	1.190	(ED.) Records and history of the United States Geological Survey. U.S. Geological Survey, Circular 1179, CD-ROM. [Includes: Inventory of the records of the United States Geological Survey Record Group 57: In the National Archives, compiled by Renée M. Jaussaud, and text of U.S. Geological Survey Circular 1050, The United States Geological Survey: 1879-1989, by Mary C. Rabbitt.]
Nelson, E. V	w.	
1921	1.98	Bibliography of lower California. U.S. National Academy of Sciences, Memoirs, 16(1).
Niles, Wesl	ey E., AND	Douglas, Charles L.
1977	1.244	(PROJECT DIRECTORS, PRINCIPAL AUTHORS) <i>Biota of Lake Mead National Recreation Area, Nevada/Arizona : project report no. 1 : annotated checklist and bibliography.</i> (James Holland, Craig Downer, John Blake, Jeffrey Schwartz, and George T. Austin, contributing authors.) Las Vegas: Cooperative National Park Resources Studies Unit, University of Nevada at Las Vegas, 249 pp. (Contract Nos. CX8000-4-0031, CX8000-6-0034.)
North, Diar	ne M. T.	
1988	1.323	The maps, plans and sketches of Herman Ehrenberg : a carto-bibliography. <i>California Map Society, Occasional Paper 1</i> , 16 pp.
Nutt, Cathe	erine T.	
1976	1.99	 (COMPILER, ANNOTATOR) The Spanish Southwest, 1519-1776 and after : a bibliography of selected titles to commemorate the Bicentennial of the United States. Northern Arizona University Libraries, Discovery Series, (10), 60 pp. ■ CROSS-LISTINGS CITED» GCNHA Monograph 8: page xxvii
Nutt, Cathe	erine T., ANI	> Editors of Discovery
1978	1.100	<pre>(COMPILER, ANNOTATOR) Grand Canyon and the Colorado Plateau : a bibliography of selected titles in the NAU Libraries. Northern Arizona University Libraries, Discovery Series, (14), 64 pp. (Copyright 1976 Edith Lehnert.) [Also 2nd printing, 1978, which adds to the cover the price, \$2.00.]</pre>

PART 1. BIBLIOGRAPHICAL PUBLICATIONS FOR THE GRAND CANYON AND LOWER COLORADO RIVER REGIONS

1	
(<u>ا</u>
<u>۱</u>	/

Orozco y Berra, Manuel

1871	1.406	Materiales para una cartografia Mexicana, por el ingeniero. Edicion de la Socieded de Geografia y Estadistica. México: Imprenta del Gobierno, 337 [340] pp. [In Spanish.]
Orth, Dona	d J.	
1990	1.101	(COMPILER; WITH Elizabeth Unger Mangan) <i>Geographic names and the federal</i> government : a bibliography, Washington, D.C.: Geography and Map Division, Library

of Congress.

Р

Panghorn, Mark White, Jr.

1950	1.102	(COMPILER, ED.) The earth for the layman : selected books and pamphlets (mostly non-
		technical) on geology, mining, rocks, minerals and gems, fossils, evolution and related
		subjects. Washington, D.C.: National Research Council, American Geological Institute
		Report 2, preliminary ed., 2nd printing with corrections, 50 pp. [mimeographed].

Payne, William

2006	1.273	The Salton Sea: A selective annotated bibliography. Reference Services Review,
		34(2): 316-321.

Pedersen, Sarah

1980	1.103	(WITH Joan Lutes, Bob Sorgenfrei, and Rick Startzman) <i>Emery Kolb : a guide to the Kolb Collection in the NAU Libraries.</i> Flagstaff, Arizona: Northern Arizona University Libraries, v, 22 pp. (Discovery Series, 17.) ≡ CROSS-LISTINGS CITED» GCNHA Monograph 8: page 12-7 FQ1:S-13
1987	1.196	(WITH Joan Lutes, Bob Sorgenfrei, and Rick Startzman) <i>Emery Kolb : a guide to the Kolb Collection in the NAU Cline Library.</i> Flagstaff, Arizona: Northern Arizona University, Cline Library, v, 22 pp. (Discovery Series, 17.)

Pederson, Jordan, AND Pederson, Aurelia L.

1976	1.245	Tassel-eared squirrels of North America; a bibliography. Utah Division of Wildlife	
		Resources, Publication 76-14, 22 pp.	

PART 1. BIBLIOGRAPHICAL PUBLICATIONS FOR THE GRAND CANYON AND LOWER COLORADO RIVER REGIONS

Perry, Thomas; Yahnke, James; O'Meara, Scott; AND Holdren, Chris

2009	1.337	<i>Cienega de Santa Clara literature review.</i> Denver: U.S. Bureau of Reclamation, Technical Service Center, 34 pp. [Bibliography, pp. 21-34.]
2009	1.338	Appendix E. Cienega de Santa Clara literature review. <i>In:</i> U.S. Bureau of Reclamation, Yuma Area Office, Environmental Compliance Group, <i>Final Environmental Assessment : Yuma Desalting Plant pilot run.</i> Yuma, Arizona: U.S. Bureau of Reclamation, Yuma Area Office, 34 pp. [separately paginated]. [Bibliography, pp. 21-34.]

Pestana, Harold R.

1972	1.104	Bibliography of Congressional geology. New York: Hafner Publishing Co., 285 pp. ("Includes and indexes all of the geologic documents published from 1818 to 1907 in
		the congressional documents set.")
		CROSS-LISTINGS CITED» GCNHA Monograph 8: page 3-73

Phillips, Philip Lee

1901	1.376	A list of maps of America in the Library of Congress : preceded by a list of works relating to cartography. Washington, D.C.: U.S. Government Printing Office, 1137 pp. [Title-page caption: "Library of Congress Division of Maps and Cahrts".] ["A Bibliography of Cartography", pp. 5-90; "Maps of America in the Library of Congress", pp. 91-1137.]
1909	1.390	(COMPILED UNDER THE DIRECTION OF) A list of geographical atlases in the Library of Congress with bibliographical notes. Volume I. Atlases. Washington, D.C.: U.S. Government Printing Office, pp. i-xiii, 1-1208.
1909	1.391	(COMPILED UNDER THE DIRECTION OF) A list of geographical atlases in the Library of Congress with bibliographical notes. Volume II. Author list, index. Washington, D.C.: U.S. Government Printing Office, pp. 1209-1659.
1914	1.392	(COMPILED UNDER THE DIRECTION OF) <i>A list of geographical atlases in the Library of Congress with bibliographical notes. Volume III. Titles 3266-4087.</i> Washington, D.C.: U.S. Government Printing Office, cxxxvii, 1030 pp.
1920	1.393	(COMPILED UNDER THE DIRECTION OF) <i>A list of geographical atlases in the Library of Congress with bibliographical notes. Volume IV. Titles 4088-5234.</i> Washington, D.C.: U.S. Government Printing Office, clxiii, 639 pp. [<i>NOTE:</i> Series continues with LeGear (1958-1992).]

Pilling, James Constantine

NO DATE 1.229 Proof-sheets of a bibliography of the languages of the North American Indians : by James Constantine Pilling. (Distributed only to collaborators.) Brooklyn, New York, New York: Central Book Co., Inc., xl, 1135 pp. [Facsimile reprint of Pilling (1885). 750 copies only.]

PART 1. BIBLIOGRAPHICAL PUBLICATIONS FOR THE GRAND CANYON AND LOWER COLORADO RIVER REGIONS

1885	1.230	Proof-sheets of a bibliography of the languages of the North American Indians : by
		James Constantine Pilling. (Distributed only to collaborators.) Washington, D.C.: U.S.
		Government Printing Office, xl, 1135 pp. (U.S. Bureau of American Ethnology,
		Miscellaneous Publication 2.) [100 copies only; Thomas indicates 110 copies.]
		■ CROSS-LISTINGS THOMAS 343

Poore, Benj	jamin Perley	,
1885	1.105	(COMPILER) A descriptive catalogue of the government publications of the United States, September 5, 1774-March 4, 1881. Washington, D.C.: U.S. Government Printing Office, 1392 pp. (U.S. 48th Congress, 2nd Session, Senate Miscellaneous Document 67.)
Powell, Dor	nald M.	
1960	1.106	An Arizona gathering : a bibliography of Arizoniana, 1950-1959. Tucson: Arizona Pioneers' Historical Society, 77 pp. (Pamphlet Series, 2) [400 copies.] [Superseded by Powell (1973, ITEM NO. 1.111).]
1962	1.107	Arizona fifty : a list of fifty books about Arizona published since statehood. Tucson: [no imprint], 49 pp.
1969	1.108	New Mexico and Arizona in the serial set, 1846-1861. <i>New Mexico Historical Review</i> , 44(4) (October).
1970	1.109	New Mexico and Arizona in the serial set, 1846-1861. <i>New Mexico Historical Review</i> , 45(1) (January):.
1970	1.110	New Mexico and Arizona in the serial set, 1846-1861. Los Angeles: Dawson Book Shop, Tucson: Overland Book Shop, and Van Nuys, California: J. E. Reynolds, [unpaginated]. [Reprinted from New Mexico Historical Review.] CROSS-LISTINGS FQ8:307, 307a
1973	1.111	An Arizona gathering II, 1950-1969 : an annotated bibliography. Tucson: University of Arizona Press, 207 pp. [Supersedes Powell (1960, ITEM NO. 1.106).] ≡ CROSS-LISTINGS CITED» GCNHA Monograph 8: page xxix FQ8:309 FQ9:440 FQ10:263 FQ11:313A, 313B FQ11B:135 FQ12:369 FQ13:354A, 354B FQ19:470 FQ24/2:627 FQ28:119 FQ29:117
Powell, Dor	nald M., AND	Rice, Virginia E.
1978	1.112	(COMPILERS) The Arizona index : a subject index to periodical articles about the State. Boston: G. K. Hall and Co., 2 volumes.

Powell, Lawrence Clark

19551.207Heart of the Southwest: A selective bibliography of novels, stories and tales laid in
Arizona and New Mexico and adjacent lands. Los Angeles: Printed for Dawson's Book
Shop at the Platin Press, 42 pp., map.

■ CROSS-LISTINGS |CITED» GCNHA Monograph 8: page xxix|

PART 1. BIBLIOGRAPHICAL PUBLICATIONS FOR THE GRAND CANYON AND LOWER COLORADO RIVER REGIONS

1958	1.208	A southwestern century: A bibliography of one hundred books of non fiction about the Southwest. (Illustrated by Tom Lea.) Van Nuys, California: J. E. Reynolds, 29 pp.
1958	1.113	A Southwestern century. Arizona Highways, 34(3) (March): 1, 10-13, 32-35.
Pugh, Bob		
1989	1.114	Arizona people, places and history. Part I. An annotated catalogue of books and pamphlets on the Grand Canyon State. Tucson: The Trail to Yesterday Book Niche, [36] pp. = CROSS-LISTINGS [CITED» GCNHA Monograph 8: page xxix]
1990	1.115	Arizona people, places and history. Part II. An annotated catalogue of books and pamphlets on the Grand Canyon State. Tucson: The Trail to Yesterday Book Niche, [38] pp. = CROSS-LISTINGS [CITED» GCNHA Monograph 8: page xxix]
1990	1.116	Arizona people, places and history. Part III. An annotated catalogue of books and pamphlets on the Grand Canyon State. Tucson: The Trail to Yesterday Book Niche, [38] pp. = CROSS-LISTINGS [CITED» GCNHA Monograph 8: page xxix]
1991	1.117	Arizona people, places and history. Part IV. An annotated catalogue of books and pamphlets on the Grand Canyon State. Tucson: The Trail to Yesterday Book Niche, [38] pp. = CROSS-LISTINGS [CITED» GCNHA Monograph 8: page xxix]
1991	1.118	Arizona people, places and history. Part V. An annotated catalogue of books and pamphlets on the Grand Canyon State. Tucson: The Trail to Yesterday Book Niche, [38] pp. = CROSS-LISTINGS [CITED» GCNHA Monograph 8: page xxix]
1992	1.119	Arizona people, places and history. Part VI. An annotated catalogue of books and pamphlets on the Grand Canyon State. Tucson: The Trail to Yesterday Book Niche, [38] pp. = CROSS-LISTINGS [CITED» GCNHA Monograph 8: page xxix]
1992	1.120	Arizona people, places and history : Part VII. An annotated catalogue of books and pamphlets on the Grand Canyon State. Tucson: The Trail to Yesterday Book Niche, [38] pp.
1994	1.121	Arizona people, places and history : Part VIII. An annotated catalogue of books and pamphlets on the Grand Canyon State. Tucson: The Trail to Yesterday Book Niche, [38] pp.
1994	1.122	Arizona people, places and history : Part IX. An annotated catalogue of books and pamphlets on the Grand Canyon State. Tucson: The Trail to Yesterday Book Niche, [40] pp.

19951.123Arizona people, places and history : Part X. An annotated catalogue of books and
pamphlets on the Grand Canyon State. Tucson: The Trail to Yesterday Book Niche,
[38] pp.

PART 1. BIBLIOGRAPHICAL PUBLICATIONS FOR THE GRAND CANYON AND LOWER COLORADO RIVER REGIONS

Puttick and Simpson [firm]

1880 1.416 Bibliotheca Mexicana : or a catalogue of the library of rare books and important manuscripts relating to Mexico and other parts of Spanish America, formed by the late Señor Don José Fernando Ramirez, President of the late Emperor Maximillian's First Ministry, comprising: Fine specimens of the presses of the early Mexican typographers, Juan Cromberger, Juan Pablos, Antonio Espinosa, Pedro Acharte, Pedro Balli, Antonio Ricardo, Melchior Ocharte; a large number of works, both printed and MS., on the Mexican Indian languages and dialects; the civil and ecclesiastical history of Mexico and its provinces; collections of laws and ordinances relating to the Indies. Valuable unpublished manuscripts relating to the Jesuit missions in Texas, California, China, Peru, Chile, Brasil, etc.; collections of documents; sermons preached in Mexico; etc. etc. To be sold by auction, by Messrs Puttick and Simpson, auctioneers of literary property and works of art, at their gallery, No. 47, Leicester Square, London, W.C., (formerly the mansion of Sir Joshua Reynolds, P.R.A.). [No separate imprint], 165 pp. [Cover title: Bibliotheca Mexicana. A catalogue of the library of valuable books and important MSS. chiefly relating to Mexico formed by the late Señor Don José Fernando Ramirez.]

Q

Quartaroli, Richard D.

2003 1.221 (COMPILER) Expanded index. *In:* Farquhar, Francis P., *The books of the Colorado River* and the Grand Canyon : a selective bibliography (ed., endnotes by Daniel F. Cassidy; expanded index by Richard D. Quartaroli). Flagstaff, Arizona: Fretwater Press, pp. [81]-97.

R

Ravich, Karen

 1974
 1.124
 Wide deeps, big water : a bibliographic guide to the Grand Canyon and the Colorado River. Master's thesis, [institution not determined], 66 pp.

 ■ CROSS-LISTINGS

 [CITED» GCNHA Monograph 8: page xxvii]

Rogers, Lloyd

19891.240Zane Grey's rivals; the Wright Five; Harold Bell Wright: 1872-1944. Zane Grey's
Arizona Call, 2(2) (Spring): 5-9, 2(3) (Summer): 6-7, 10. [Bibliographical points
relating to printings of five of Wright's novels; see "Wright 2. The Winning of Barbara
Worth", (Spring): 6-7.]

PART 1. BIBLIOGRAPHICAL PUBLICATIONS FOR THE GRAND CANYON AND LOWER COLORADO RIVER REGIONS

1989	1.241	A supplement for Zane Grey first editions; additions, revisions, corrections. Zane
		Grey's Arizona Call, (Supplement 7) (Summer): [1-4]. [Bibliographical points; see
		"Boulder Dam", p. [1]; "Roping Lions in the Grand Canyon", p. [3].]

Rose, Anthony J.

1984	1.125	Annotated bibliography of Colorado Plateau holdings of the Grand Canyon National Park Research Library. Northern Arizona University, Field Work Experience, History
		608, [146] pp. including 504 photocopied 3-x-5-inch cards. [Unpublished
		MANUSCRIPT, compiled on an internship between Department of History, Northern
		Arizona University, and National Park Service, Grand Canyon National Park.] [Cited
		here as a unique resource, not known to Spamer until much later.]
		E CROSS-LISTINGS CITED» GCNHA Monograph 8: page xxix

Rowell, J. C. [Rowell, Joseph Cummings]

1887	1.407	List of printed maps of California. (Supplement to the Report of the Secretary of the Board of Regents.) University of California, Library Bulletin 9, 33 pp.
1992	1.408	List of printed maps of California. (Supplement to the Report of the Secretary of the Board of Regents.) <i>In:</i> A facsimile reprint of the first cartobibliography of the printed maps of California, being: University of California Library Bulletin No. 9; List of Printed Maps of California; Berkeley, 1887; with an explanatory foreword by Alfred W. Newman. <i>California Map Society, Occasional Paper 3</i> , [2], 33 pp.

Ruder, Ruth L.

1970	1.126	(WITH Mr. and Mrs. Peter S. Bennett) Selected list of references on the Grand Canyon
		area. Museum of Northern Arizona, 42 pp. [Mimeographed.]
		CROSS-LISTINGS CITED» GCNHA Monograph 8: page xxviii

Rumery, Joyce V.

1980	1.127	Fossils of Arizona: A selected bibliography. Arizona Bureau of Geology and Mineral
		Technology, Open-File Report 80-3, 46 pp.
		CROSS-LISTINGS CITED» GCNHA Monograph 8: page xxix

S

Salazar, Teresa

1999	1.128	(COMPILER) University of Arizona Library, Special Collections (Tucson). In: Grand
		Canyon and Colorado River collections. ConservatioNews (Arizona Paper and
		Photograph Conservation Group Newsletter), 19(2) (Spring): [2-3].

PART 1. BIBLIOGRAPHICAL PUBLICATIONS FOR THE GRAND CANYON AND LOWER COLORADO RIVER REGIONS

Schmeckebier, L. F.

1904	1.130	Catalogue and index of the publications of the Hayden, King, Powell, and Wheeler Surveys; namely Geological and Geographical Survey of the Territories, Geological Exploration of the Fortieth Parallel, Geographical and Geological Surveys of the Rocky Mountain Region, Geographical Surveys West of the One Hundredth Meridian. <i>U.S.</i> <i>Geological Survey, Bulletin 222</i> , 208 pp. E CROSS-LISTINGS CITED» GCNHA Monograph 2: page 75 CITED» GCNHA Monograph 8: page xxix FQ3:186 FQ5:248 FQ6:239 FQ7:206 FQ8:394 FQ9:533 FQ15:565 FQ16:178 FQ19:532 FQ22:328 GUIDON 531 THOMAS 976
1971	1.353	Catalogue and index of the publications of the Hayden, King, Powell, and Wheeler Surveys. New York: Da Capo Press, 208 pp. [Facsimile reprint of Schmeckebier (1904, ITEM NO. 1.130).]

Schmidt, Nancy; Reynolds, Steven J.; AND Horstman, Kevin C.

1991 1	.131	AZGEOBIB; preliminary version. Arizona Geological Survey, Open-File Report 91-4,
		MS-DOS computer disk, or 302-page printout. [NOTE: A printout from the disk, single-
		spaced 10-point Times Roman, with 1-inch margins, produced 432 pages.]
		E CROSS-LISTINGS CITED» GCNHA Monograph 8: page xxix-xxx

Schmutz, Ervin M.

1978	1.132	Classified bibliography on native plants of Arizona. Tucson: University of Arizona
		Press, 160 pp.
		E CROSS-LISTINGS CITED» GCNHA Monograph 8: page 4-25

Schnabel, Lorraine, AND Welty, John W.

1986	1.330	Bibliography for metallic mineral districts in La Paz, Mohave, and Yuma Counties,
		Arizona. Arizona Bureau of Geology and Mineral Technology, Geological Survey
		Branch, Circular 25, 45 pp.

Schwab, Orrin

1993	1.133	A price guide to scarce and rare books and pamphlets on Mormonism and Mormon
		history. Logan, Utah: Orrin Schwab Books, 2nd ed., 188 pp.

Schwartzlose, Richard A.; Alvarez Millán, Danténoc; AND Brueggeman, Peter

1992 1.185 Golfo de California: Bibliografía de las ciencias marinas. Gulf of California: Bibliography of marine sciences. [No place]: Universidad Autónoma de Baja California, 425 pp. (Scripps Institution of Oceanography Technical Report.) [With Introduction in Spanish and English.] [NOTE: A 2MB digital format also distributed in ASCII format on diskettes as follows: For IBM or compatible machines: 2 High Density or 8 Double Density 5.25-inch diskettes; or 2 High Density or 4 Double Density 3.5inch diskettes. For Macintosh machines: 3 800KB diskettes. Digital versions were available from University of California at San Diego, Scripps Institution of Oceanography Library by sending blank diskettes to the Public Services Librarian.]

PART 1. BIBLIOGRAPHICAL PUBLICATIONS FOR THE GRAND CANYON AND LOWER COLORADO RIVER REGIONS

Sealock, Richard B., AND Seely, Pauline A.		
1948	3 1.129	Bibliography of place name literature : United States, Canada, Alaska and Newfoundland. Chicago: American Library Association, 331 [332] pp. [See "Arizona", pp. 44-45.]
Selle, Ty	/ler	
1999	9 1.186	(COMPILER) Arizona water survey : an examination of water collections in Arizona repositories. Arizona Department of Library, Archives, and Public Records, History and Archives Division, 69 pp.
1999	9 1.296	(COMPILER) Water holdings in the State Archives. [Phoenix]: Arizona State Library, Archives and Public Records, History and Archives Division, 20 pp.
Serindia	Gallery	
NO D	ate 1.356	Sven Anders Hedin : catalogue of a private collection : Katalog einer Privatsammlung : 斯文赫定 私人收藏目录 [Sīwén hè dìng : sīrén shōucáng mùlù]. Bangkok: Serindia Gallery, 144 pp. [including wraps]. [2015.] [Bibliographical entries in English; with multilingual title, thus. Introductions in English (p. 5), German (p. 6), and Chinese (p. 7). Hedin's <i>Grand Canyon</i> , p. 38, and <i>Från Pol till Pol</i> , pp. 65-68. See pertinent Hedin citations herein, in <u>Part 2</u> and <u>Part 6</u> .]
Shephe	rd, Frank I.	
1934	4 1.314	A bibliography of the historical, scientific and engineering literature relating to the Imperial Valley and vicinity and the lower Colorado River. [El Centro, California?]: [Central Junior College?], 332 pp.
Sherbro	oke, Wade C., 4	AND Haase, Edward F.
1974	4 1.430	Jojoba: A wax-producing shrub of the Sonoran Desert. Literature review and annotated bibliography. <i>Arid Lands Resource Information Paper 5</i> (University of Arizona, Office of Arid Lands Studies), 141 pp.
Silva Ol	ivares, Austrebe	erto
201	5 1.322	Índice de los artículos de <i>El Río</i> del número 1 al 30 por autores y por temas. <i>El Río</i> (Sociedad de Historia "Centenario de Mexicali", and Universidad Autónoma de Baja California), 8(30) (October/December, Suplemento): 5-30. [<i>NOTE</i> : All items in <i>El Río</i> nos. 1-30 are cited in this bibliography.] [In Spanish.]
2018	3 1.361	Índices de las revistas El Río, números 1 al 40. <i>El Río</i> (Sociedad de Historia "Centenario de Mexicali", and Universidad Autónoma de Baja California), 10(41) (July/September): 34-36, 41-45. [In Spanish.]

PART 1. BIBLIOGRAPHICAL PUBLICATIONS FOR THE GRAND CANYON AND LOWER COLORADO RIVER REGIONS

Silvera, Katherine M.				
1968	1.424	Baja California bibliography : 1965-1966 : a supplement. La Jolle, California: Baja Californianos of the Friends of the University of California San Diego Library, 42 pp. [Supplement to Barrett (1957, 1967).]		
Simony, Ma	aggy			
1987	1.134	(ED.) The traveler's reading guide : ready-made reading lists for the armchair traveler. New York: Facts on File, revised, updated, 500 pp. [See pp. 316-319.]		

Sonnenschein, William Swan

1891	1.346	The best books : a reader's guide to the choice of the best available books (about 50,000) in every department of science[,] art and literature with the dates of the first and last editions and the price[,] size and publisher's name of each book : a contribution towards systematic bibliography. New York: G. P. Putnam's Sons, and London: Swan Sonneschein and Co., 2nd ed., 1009 pp. [See under "IX. Geology and Palæontology: General" (p. 505 ff), subsection 39, "Geology, &c., of North America) (p. 512 ff), and there under "United States. Generally." (p. 512; square brackets are part of the quotation): "Geographical and Geological Survey of the Territories, ed. F. V. =Hayden [Am.]; pl. <i>Washington</i> 67-83" (<i>i.e.</i> , 1867-1883), which includes there (square brackets and ellipsis are part of the quotation): "Exploration ['69-'72] of the Colorado River and Tributaries J. W. Powell 4° 75" (<i>i.e.</i> , 1875). Note that this title is misattributed as a Hayden Survey production. Also listed (p. 512, square brackets are part of the quotation), under "Geolog. Survey of the U. S. [by Act of 1879 now incl. all Surveys by Govt. except Coast Survey & local surveys of Gen. Land Off.]", under "Monographs, vols. ixii.; pl. <i>Washington</i> , 81-89 <i>in prog.</i> ": "II.: Tertiary History of Grand Canon District C. E. Dutton." No further details.]
------	-------	--

Spamer, Earle E. ¹⁵

1981	1.135	(COMPILER; WITH George H. Billingsley, William J. Breed, Robert C. Euler, and Grace Keroher) Bibliography of the Grand Canyon and the lower Colorado River; 1540- 1980. Grand Canyon Natural History Association, Monograph 2, 119 pp. [See Appendix to Part 1 herein for contents and arrangement of this edition.] [Superseded by Monograph 8 (1990, ITEM NO. 1.141).] = CROSS-LISTINGS [CITED» GCNHA Monograph 8: page xxviii] FQ1:S-17 FQ7:213a FQ9:556 FQ10:319A FQ11:378A, 378B FQ12:428A FQ12A:209 FQ16:189 FQ17:430 FQ19:560 FQ24/2:807 FQ27:179 FQ28:151
1983	1.136	Geology of the Grand Canyon: An annotated bibliography, 1857-1982, with an annotated catalogue of Grand Canyon type fossils. (Foreword by Edwin D. McKee.) Geological Society of America, Microform Publication 13, 543 [544] pp. on six 98- frame fiche. E CROSS-LISTINGS [CITED» GCNHA Monograph 8: page xxviii]
1984	1.137	Geology of the Grand Canyon: An annotated bibliography, with an annotated catalogue of Grand Canyon type fossils. Volume 2. Supplement to the annotated

¹⁵ The Geological Society of America *Microform Publications* by Spamer, cited in THE GRAND CANON, have since been made commercially available as PDFs online through <u>https://pubs.geoscienceworld.org/books/</u> (note added May 2019).

PART 1. BIBLIOGRAPHICAL PUBLICATIONS FOR THE GRAND CANYON AND LOWER COLORADO RIVER REGIONS

bibliography (1857-1983), Supplement and revisions to the annotated catalogue. *Geological Society of America, Microform Publication 14*, 229 pp. on three 98-frame fiche.

■ CROSS-LISTINGS |CITED» GCNHA Monograph 8: page xxviii

- 1988 1.138 Geology of the Grand Canyon: An annotated bibliography, with an annotated catalogue of Grand Canyon type fossils. Volume 3. Second supplement (to 1987) with an annotated bibliography of the world literature on the Grand Canyon type fossil Chuaria circularis Walcott, 1899, an index fossil for the late Proterozoic. Geological Society of America, Microform Publication 17, 343 [355] pp. on four 98-frame fiche.
 E CROSS-LISTINGS [CITED» GCNHA Monograph 8: page xxviii]
- 1990 1.139 Geology of the Grand Canyon: An annotated bibliography, with an annotated catalogue of Grand Canyon type fossils. Volume 4. Third supplement (to 1989), with supplement to the annotated bibliography of the world literature on the Grand Canyon type fossil *Chuaria circularis* Walcott, 1899. *Geological Society of America, Microform Publication 20*, 178 pp. on two 98-frame fiche.

■ CROSS-LISTINGS |CITED» GCNHA Monograph 8: page xxviii

1990 1.140 Geology of the Grand Canyon: A guide and index to published graphic and tabular material (excluding paleontology); measured stratigraphic sections, cross-sections, correlation diagrams, maps, data presented in figures and tables, photographs, geological road logs and Colorado River guides, and miscellaneous lists; stratigraphic, geographic, and subject indexes; cross-indexed to *Geology of the Grand Canyon: An annotated bibliography*, Geological Society of America, Microform Publications 13, 14, 17, and 20, Volumes 1 through 4. *Geological Society of America, Microform Publication 21*, xlix + 674 pp. on eight 98-frame fiche.

■ CROSS-LISTINGS |CITED» GCNHA Monograph 8: page xxviii

- - ≡ REVIEWS AND NOTICES Laird, 1991, ITEM NO. 30.137
- 1992 1.142 Geology of the Grand Canyon: A guide and index to published graphic and tabular data (excluding paleontology). Volume 2. *Geological Society of America, Microform Publication 22*, 125 pp. on two 98-frame fiche.
 E CROSS-LISTINGS [CITED» GCNHA Monograph 8: page xxx]
- 1992 1.143 Geology of the Grand Canyon: An annotated bibliography, with an annotated catalogue of Grand Canyon type fossils. Volume 5. Fourth supplement (to 1991) with second supplement to the annotated bibliography of the world literature on the Grand Canyon type fossil *Chuaria circularis* Walcott, 1899. *Geological Society of America, Microform Publication 23*, 234 pp. on three 98-frame fiche.

■ CROSS-LISTINGS |CITED» GCNHA Monograph 8: page xxx|

PART 1. BIBLIOGRAPHICAL PUBLICATIONS FOR THE GRAND CANYON AND LOWER COLORADO RIVER REGIONS

1992	1.144	The Grand Canyon fossil record; a source book on paleontology of the Grand Canyon and vicinity, northwestern Arizona and southeastern Nevada. Bibliography; indexes to taxa, stratigraphic records, localities, and repositories of type, figured, and cited specimens. <i>Geological Society of America, Microform Publication 24</i> , 1008 pp. on eleven 98-frame fiche. E CROSS-LISTINGS [CITED» GCNHA Monograph 8: page xxx]
1993	1.145	(COMPILER; WITH Daniel F. Cassidy and John Irwin) Bibliography of the Grand Canyon and the lower Colorado River; from 1540. Supplement 1. 1992. <i>Grand Canyon</i> <i>Natural History Association, Monograph 8, Supplement 1</i> , SEPARATELY PAGINATED SECTIONS [continuing pagination of 1990 ed. and initiating some new section paginations] [156 pp. total]. [1993.] [Also distributed on microfiche and in electronic form on 5.25-inch diskettes.] [See <u>Appendix to Part 1</u> herein for collated pagination sequence and tab placements for 1990 edition and <i>Supplement 1</i> .] [Superseded by <i>A</i> <i>Bibliography of the Grand Canyon and Lower Colorado River</i> (online 2000-2021, www.grandcanyonbiblio.org, no longer accessible) and by <i>THE GRAND CANON</i> (2012- date).] E CROSS-LISTINGS FQ8:411a FQ9:555 FQ9A:89 FQ10:319B, 319C FQ11:378D FQ12:428C FQ13:413 FQ22:338 FQ24/2:808A E REVIEWS AND NOTICES Laird, 1993, ITEM NO. 30.146
2000	1.265	<pre>(WITH CONTRIBUTORS Richard D. Quartaroli and Daniel F. Cassidy) A bibliography of the Grand Canyon and lower Colorado River. [First posted to internet in January 2000, www.grandcanyonbiblio.org; sponsored by Grand Canyon Association. Continously updated to 2015. Removed in October 2021.]</pre>
2012	1.311	The Grand Canon: 1548-2012. A directory to 48,600 published items and new content on the Grand Canyon and lower Colorado River Region—Arizona, Nevada, California, Baja California, Sonora—Southwestern United States–Northwestern Mexico. Philadelphia: Earle E. Spamer, CD-ROM (book-layout PDF format, pagination [1-2], i-l, 1-1826, I-XVIII, 1827-4988, I-XII, 4989-5207; bibliography, pp. 353-5019.) (A Raven's Perch Digital Production.) • [This 1st ed. may also be downloaded as a single PDF file from the Raven's Perch Media website (https://ravensperch.org).]
2015	1.312	The Grand Canon: Second edition, 1542-2014. A bibliography of 65,000 published items in printed and other media about or including the Grand Canyon and lower Colorado River Regions—Arizona, Nevada, California, Baja California, Sonora—Southwestern United States–Northwestern Mexico. Philadelphia: Raven's Perch, DVD (book-layout PDF format, pagination [iv], 6798 pp.). [Disk includes the 1st ed. (see ITEM NO. 1.311)] • [The 2nd ed. may also be downloaded as a single PDF file from the Raven's Perch Media website (https://ravensperch.org).]
2019	1.360	The Grand Canon : a worldwide bibliography of the Grand Canyon and lower Colorado River regions in the United States and Mexico, 1535–2018 : 90,000 categorized and augmented citations for publications from around the world in 95 languages : with extensive background and supporting information. / El Gran Canon : una bibliografía mundial del regiones del Gran Cañón y bajo Río Colorado en los Estados Unidos y México, 1535-2018 : 90 000 citaciones categorizadas y aumentadas para publicaciones del alrededor del mundo en 95 idiomas : con antecedentes extensivos e información de apoyo : (idioma principal del tomo en inglés). Philadelphia: Raven's Perch Media, 3rd ed., Portable Document Format (PDF) (pagination 11,724 p. : [I-X], I-XVI, [1-2], A-M, Español A-N, [1-2], i-xiii [xiv], Introduction 1-487 [488], [1-2],

PART 1. BIBLIOGRAPHICAL PUBLICATIONS FOR THE GRAND CANYON AND LOWER COLORADO RIVER REGIONS

		Bibliography 1-10,993 [10,994], [1-2], Nomenclatural Appendix 1-163 [164], [1-2]). [The title-page, Abstract, and Executive Summary are also provided in Spanish.] [Posted online in January 2019 on the Raven's Perch Media website (https://ravensperch.org), divided into its component pieces. [NOTE: In May 2019 the contiguous, full volume was made available on the Raven's Perch website, together with the 1st and 2nd eds. The 3rd ed. as a single PDF may also be downloaded from the digital library of the American Philosophical Society Library at https://diglib.amphilsoc.org/islandora/object/grand-canon-%3A-worldwide- bibliography-grand-canyon-and-lower-colorado-river-regions; the volume may also be accessed through the APS's catalog record: http://opac.amphilsoc.org/cgi- bin/koha/opac-detail.pl?biblionumber=239192. (American Philosophical Society Library: https://www.amphilsoc.org/library.]] • [An interim Supplement, comprising new citations and significant emendations to previously published citations since the January 2019 release of the 3rd ed., is available at https://ravensperch.org/supplement in advance of the 4th ed.] = REVIEWS AND NOTICES Anonymous, 2019, ITEM NO. 30.1388; Spamer, 2019, ITEM NO. 30.1395
2019	1.363	Bibliography of paleontology of the Grand Canyon region and in the stratigraphic continuity of Grand Canyon formations : compiled to commemorate the centennial of Grand Canyon National Park and National Fossil Day 2019 : extracted from The Grand Canon, a worldwide bibliography of the Grand Canyon and lower Colorado River regions in the United States and Mexico. [No place]: Raven's Perch Media, 120 pp. [PDF format accessible at https://ravensperch.org/bibliography-of-paleontology-of-the-grand-canyon-region/ .] [First version posted online in May 2019; occasionally updated thereafter (dated on title-page verso).]
2020	1.426	The Grand Canon : a worldwide bibliography of the Grand Canyon and Lower Colorado River regions in the United States and Mexico : Part 25 special preprint in advance (April 2020) of the unscheduled 4th Edition. [No place]: Raven's Perch Media, PDF, 564 pp. ("Part 25 has doubled in size since the release of the 3rd Edition of The Grand Canon in January 2019. In addition, significant cross-listings to Carl I. Wheat's Mapping the Transmississippi West have been added for the first time to this part of the bibliography. And, a third section has been introduced that lists all maps in Part 25 in chronological order.") [Includes significant emendations.] [Accessible through https://ravensperch.org.] [Superseded by the Cartobibliography (Spamer, 2021).]
2020	1.427	The Grand Canon : a worldwide bibliography of the Grand Canyon and Lower Colorado River regions in the United States and Mexico : Part 25 special preprint (version 2— October 2020) in advance of the 4 th Edition of The Grand Canon. [No place]: Raven's Perch Media, PDF, 850 pp. ("Part 25 has hugely increased in size and has undergone significant editing since the release of the 3rd Edition of <i>The Grand Canon</i> in January 2019. In addition, significant cross-listings to Carl I. Wheat's Mapping the <i>Transmississippi West</i> have been added for the first time to this part of the bibliography. And, a third section has been introduced that lists all maps in Part 25 in chronological order.") [Accessible through <u>https://ravensperch.org</u> .] [Superseded by the Cartobibliography (Spamer, 2021).]
2021	1.428	Cartobibliography of the Grand Canyon and lower Colorado River regions in the United States and Mexico, 1535–2021 : an accompaniment to THE GRAND CANON, a worldwide bibliography of the Grand Canyon and lower Colorado River regions. Philadelphia: Raven's Perch Media, 1st ed. March 2021, Ixxiii, 1098 pp., distributed digitally principally by online download; electronic resource PDF format accessible at https://ravensperch.org . [NOTE: The volume as sent to the U.S. Copyright Office on March 2, 2021, contained an erroneous credit for the cover illustration, indicating Humboldt (1811). Shortly later, a revised copy replaced it on the Raven's Perch

PART 1. BIBLIOGRAPHICAL PUBLICATIONS FOR THE GRAND CANYON AND LOWER COLORADO RIVER REGIONS

website and elsewhere, which may be identified by the correct legend, crediting Z. M. Pike (1810), and including at lower-right of inside front cover, adjacent to this credit, "Rev. 3/31".]

- 2022 1.434 The Grand Canon : a worldwide bibliography of the Grand Canyon and lower Colorado River regions in the United States and Mexico, 1535-2021 : 106,000 categorized and augmented citations for publications from around the world in 114 languages : with extensive background and supporting information. Volume 1: Introduction and bibliography. Philadelphia: Raven's Perch Media, xii, 1343 pp. [PDF, https://ravensperch.org.]
- 2022 1.435 Cartobibliography of the Grand Canyon and lower Colorado River regions in the United Staets and Mexico, 1535-2021 : Second edition. Philadelphia: Raven's Perch Media, xii, 1343 pp. (The Grand Canon, Volume 2.) [PDF, <u>https://ravensperch.org</u>.]
- 20221.436Mapping Grand Canyon : a chronological cartobibliography. Philadelphia: Raven's
Perch Media, 194 pp. [1st ed. PDF, https://ravensperch.org.]
- 2022 1.431 (ED., COMPILER) The Grand Canyon! A worldwide, year-by-year anthology and annotated bibliography of personal encounters with the world's greatest draw 1540– 2022. Philadelphia: Raven's Perch Media, xii, 1343 pp. [PDF, https://ravensperch.org.]
- 2022 1.432 (ED., COMPILER) "My God, there it is!" The world encounters the Grand Canyon, 1540– 1926. Philadelphia: Raven's Perch Media, xii, 885 pp. [PDF, https://ravensperch.org.]
- 20221.433The Leipzig imprints of Balduin Möllhausen's Reisen in die Felsengebirge Nord-
Amerikas bis zum Hoch-Plateau von Neu-Mexico (1860, 1861): Bibliographical notes.
Philadelphia: Raven's Perch Media, 20 pp. [PDF, https://ravensperch.org.]
- 2022 1.437 Bibliography of administration and management issues in federally administered lands of the Grand Canyon area. Philadelphia: Raven's Perch Media, 493 pp. [PDF, <u>https://ravensperch.org</u>.] [Divided into separate sections: I. Grand Canyon National Park (*with* Glen Canyon National Recreation Area—Lees Ferry, Vermilion Cliffs National Monument, Pipe Spring National Monument, Grand Canyon–Parashant National Monument, Gold Butte National Monument. II. Colorado River in Grand Canyon National Park. III. Lake Mead National Recreation Area. IV. Kaibab National Forest (North Kaibab and Tusayan Ranger Districts). V. Issues Relating to Boundaries of Federal, State, and Native American Lands.]
- 2022 1.438 Bibliography of Native Americans traditionally associated with the Grand Canyon. Philadelphia: Raven's Perch Media, 496 pp. [PDF, <u>https://ravensperch.org</u>.] [Divided into separate sections for: Havasupai Tribe; Hopi Tribe; Hualapai Tribe; Kaibab Band of Paiute Indians, and Regional Paiute Bands; Navajo Nation; Pueblo of Zuni; Yavapai– Apache Nation; Unaffiliated Tribes; Native Americans Generally.]
- 2022 1.439 Bibliography of ichthyology of the Lower Colorado River: Glen Canyon Dam to the Río Colorado Delta, Grand Canyon tributaries, and lower Virgin and Muddy Rivers.
 Philadelphia: Raven's Perch Media, 190 pp. [PDF, <u>https://ravensperch.org</u>.]
 [Bibliography typographically distinguishes between citations for the Grand Canyon region and the Lower Colorado River and delta regions.]
- 20221.440Bibliography of botany of the Grand Canyon region.Philadelphia: Raven's PerchMedia, 225 pp.[PDF, https://ravensperch.org.]

PART 1. BIBLIOGRAPHICAL PUBLICATIONS FOR THE GRAND CANYON AND LOWER COLORADO RIVER REGIONS

2022	1.441	Bibliography of entomology of the Grand Canyon region (insects, arachnids, and other arthropods). Philadelphia: Raven's Perch Media, 90 pp. [PDF, <u>https://ravensperch.org</u> .]
2022	1.442	Bibliography of invertebrates of the Grand Canyon region (except insets and other arthorpods). Philadelphia: Raven's Perch Media, 31 pp. [PDF, <u>https://ravensperch.org</u> .]
2022	1.443	Bibliography of non-avian terrestrial veretebrates of the Grand Canyon region. Philadelphia: Raven's Perch Media, 163 pp. [PDF, <u>https://ravensperch.org</u> .]
2022	1.444	<i>Bibliography of ornithology of the Grand Canyon region.</i> Philadelphia: Raven's Perch Media, 99 pp. [PDF, <u>https://ravensperch.org</u> .]
2022	1.445	Bibliography of protists and other microorganisms of the Grand Canyon region. Philadelphia: Raven's Perch Media, 7 pp. [PDF, <u>https://ravensperch.org</u> .]
2022	1.446	Bibliography of biology, ecology, and environment of Lake Mead, Arizona-Nevada : including Las Vegas Wash, lower Virgin River, and specific localities in Lake Mead National Recreation Area. Philadelphia: Raven's Perch Media, 162 pp. [PDF, https://ravensperch.org.]
2022	1.447	Bibliografía de la biología, ecología y medio ambiente del limítrofe y delta del Río Colorado y la parte adjacente del Alto Golfo de California (México y Estados Unidos). / Bibliography of the biology, ecology and environment of the Colorado River limitrophe and delta, and the adjacent part of the Upper Gulf of California (Mexico and United States). Philadelphia: Raven's Perch Media, 307 pp. [PDF, https://ravensperch.org.] [Bilingual title and preface.]
2022	1.448	Bibliography of biology, ecology and environment of the Salton Sea and Imperial- Mexicali Valley region (California and Baja California). Philadelphia: Raven's Perch Media, 302 pp. [PDF, <u>https://ravensperch.org</u> .]
2022	1.449	The Hoover Dam bibliography. Philadelphia: Raven's Perch Media, 353 pp. [PDF, https://ravensperch.org.] [Includes appendices: Mike O'Callaghan–Pat Tillman Memorial Bridge. Selected Maps. General Guide to Documentation for Hoover Dam and Boulder City in Historic-Places Registers. General Guide to Commercially Produced 3-D Transparency Products.]
2022	1.451	(COMPILER, ED.) <i>Bibliography and annotated checklist of living organisms first named from the Grand Canyon and vicinity (northwestern Arizona).</i> Philadelphia: Raven's Perch Media, 194 pp. [PDF, <u>https://ravensperch.org</u> .]
2023	1.452	<i>Contrary Canyon: A bibliographical guide to the Grand Canyon's unconventional past.</i> Philadelphia: Raven's Perch Media, 113 [115] pp. [PDF, <u>https://ravensperch.org</u> .]
2023	1.453	The Colorado River of the West: Cartographic styles of the 16th to 19th centuries. Philadelphia: Raven's Perch Media, 194 pp. [PDF, <u>https://ravensperch.org</u> .] [Illustrated, cartobibliographical presentation.]
2023	1.454	"It was this way" The Grand Canyon's indubitable James White and John Hance: An introduction and annotated bibliography. Philadelphia: Raven's Perch Media, 117 [118] pp. [PDF, <u>https://ravensperch.org</u> .] ≡ REVIEWS AND NOTICES Spamer, 2023, ITEM NO. 30.1630

PART 1. BIBLIOGRAPHICAL PUBLICATIONS FOR THE GRAND CANYON AND LOWER COLORADO RIVER REGIONS

2023 1.455 Art of the Grand Canyon: An introduction and annotated bibliography. Philadelphia: Raven's Perch Media, 340 [342] pp. [PDF, <u>https://ravensperch.org</u>.] ■ REVIEWS AND NOTICES Spamer, 2023, ITEM NO. 30.1630 2023 1.456 (COMPILER) 1956 — A resource quide to the Grand Canyon midair collision of Trans World Airlines Flight 2 and United Air Lines Flight 718, June 30, 1956. Philadelphia: Raven's Perch Media, 114 pp. [PDF, https://ravensperch.org.] 2023 1.458 Bibliography of Native Americans traditionally associated with the Grand Canyon. 2nd Edition (revised). Philadelphia: Raven's Perch Media, 496 pp. [PDF, https://ravensperch.org.] [Divided into separate sections for: Havasupai Tribe; Hopi Tribe; Hualapai Tribe; Kaibab Band of Paiute Indians, and Regional Paiute Bands (with Shivwitz Band of Southern Paiutes, San Juan Southern Paiute Tribe, Moapa Band of Paiutes, Las Vegas Paiute Tribe); Navajo Nation; Pueblo of Zuni; Yavapai-Apache Nation; Unaffiliated Tribes; Native Americans Generally.] 2023 1.459 Bibliography of administrative and management issues in the greater Grand Canyon region. 2nd Edition (revised). Philadelphia: Raven's Perch Media, 511 pp. [PDF, https://ravensperch.org.] [Revised title and contents. Divided into separate sections: I. Grand Canyon National Park (excluding Colorado River); II. Colorado River in Grand Canyon National Park; III. Lake Mead National Recreation Area; IV. Kaibab National Forest (North Kaibab and Tusavan Ranger Districts); V. Other Administrative and Private Areas Within the Region; VI. Issues Relating to Boundaries of Federal, State, and Native American Lands.] 2023 1.460 View finders: Grand Canyon photographers and cinematographers. Volume 1: Introduction and annotated photobibliography and filmography 648 pp. Philadelphia: Raven's Perch Media, 511 pp. [PDF, https://ravensperch.org.] 2023 1.461 View finders: Grand Canyon photographers and cinematographers. Volume 2: Annotated collection of selected postcards of the early tourist era to the mid-20th century. Philadelphia: Raven's Perch Media, 370 pp. [PDF, https://ravensperch.org.] 2023 1.462 Grand Canyon underground. The bibliographical record of caves in Grand Canyon National Park, Grand Canyon-Parashant National Monument, and vicinity (Arizona). Philadelphia: Raven's Perch Media, 90 pp. [PDF, https://ravensperch.org.] 2023 Bibliography of biology, ecology, and environment of Lake Mead, Arizona-Nevada; 1.463 including Las Vegas Wash, lower Virgin River, and specific localities in Lake Mead National Recreation Area. Second Edition. Philadelphia: Raven's Perch Media, 163 pp. [PDF, <u>https://ravensperch.org</u>.] 2023 1.464 Bibliography of botany of the Grand Canyon region. Second Edition. Philadelphia: Raven's Perch Media, 228 pp. [PDF, https://ravensperch.org.] Bibliography of entomology of the Grand Canyon region (insects, arachnids, and other 2023 1.465 arthropods). Second Edition. Philadelphia: Raven's Perch Media, 90 pp. [PDF, https://ravensperch.org.] 2023 1.466 Bibliography of ichthyology of the Lower Colorado River : Glen Canyon Dam to the Río Colorado delta, Grand Canyon tributaries, and lower Virgin and Muddy Rivers. Second Edition. Philadelphia: Raven's Perch Media, 192 pp. [PDF, https://ravensperch.org.]

PART 1. BIBLIOGRAPHICAL PUBLICATIONS FOR THE GRAND CANYON AND LOWER COLORADO RIVER REGIONS

- 2023 1.467 Bibliography of non-avian terrestrial vertebrates the Grand Canyon region (including bats). Second Edition. Philadelphia: Raven's Perch Media, 165 pp. [PDF, https://ravensperch.org.]
 2023 1.468 Bibliography of ornithology of the Grand Canyon region. Second Edition. Philadelphia: Raven's Perch Media, 101 pp. [PDF, https://ravensperch.org.]
 2023 1.469 Bibliografía de la biología, ecología y medio ambiente del limítrofe y delta del Río Colorado y la parte adyacente del Alto Golfo de California (México y Estados Unidos). Secunda adición / Bibliography of the acelerado
 - Segunda edición. / Bibliography of the ecology and environment of the Colorado River limitrophe and delta, and the adjacent part of the upper Gulf of California (Mexico and United States). Second Edition. Philadelphia: Raven's Perch Media, 312 pp. [PDF, <u>https://ravensperch.org</u>.] [Bilingual title and preface.]
- 20231.470Bibliography of the biology, ecology and environment of the Salton Sea and Imperial-
Mexicali Valley region (California and Baja California). Second Edition. Philadelphia:
Raven's Perch Media, 304 pp. [PDF, https://ravensperch.org.]
- 2024 1.457 Miles and miles of mules : an annotated bibliographical record of Grand Canyon's assistants and equine associates. Philadelphia: Raven's Perch Media, 114 pp. [PDF, <u>https://ravensperch.org</u>.] ≡ REVIEWS AND NOTICES Spamer, 2024, ITEM NO. 30.1644

Spamer, Earle E., AND Euler, Robert C.

1990	1.146	(COMPILERS) Archaeology of the Grand Canyon region. <i>In:</i> Spamer, Earle E. (compiler, with George H. Billingsley, William J. Breed, Robert C. Euler, Dorothy A. House, Grace Keroher, Valerie Meyer, Richard Quartaroli, and Lawrence E. Stevens), Bibliography of the Grand Canyon and the lower Colorado River; from 1540. <i>Grand Canyon Natural History Association, Monograph 8</i> , Part 5, pp. 5-7 to 5-15.
1990	1.147	(COMPILERS) Native Americans and the Grand Canyon. <i>In:</i> Spamer, Earle E. (compiler, with George H. Billingsley, William J. Breed, Robert C. Euler, Dorothy A. House, Grace Keroher, Valerie Meyer, Richard Quartaroli, and Lawrence E. Stevens), Bibliography of the Grand Canyon and the lower Colorado River; from 1540. <i>Grand Canyon Natural History Association, Monograph 8</i> , Part 6, pp. 6-5 to 6-11.

Spencer, Jon E., AND Richard, Stephen M.

2015	1.316	Index of geologic maps available from the Arizona Geological Survey. Arizona Geological Survey, Open-File Report 15-01, v 1.1, 32 pp.
2015	1.324	Index of geologic maps available from the Arizona Geological Survey. Arizona Geological Survey, Open-File Report 15-01, version 1.2, 32 pp.

PART 1. BIBLIOGRAPHICAL PUBLICATIONS FOR THE GRAND CANYON AND LOWER COLORADO RIVER REGIONS

Stafford, Bruce E.					
1983 1.191 Filmography : a list of canoe, kayak, raft and river conservation films (including to obtain them). Anchorage, Alaska: Knik Knoers and Kayakers, Inc., 64 pp.					
Stahler, Ge	erald				
1979	1.148	The Grand Canyon dams controversy, 1963-1968: A bibliographic research guide. Monticello, Illinois: Vance Bibliographies, 41 pp. (Public Administration Series: Bibliography; no. P-274). [Title at beginning of introduction uses semicolon after "controversy". Includes introductory essay, pp. 1-5. The bibliography also includes references that do not have direct bearing on the Grand Canyon, but instead are references to the context of contemporary issues of politics and the environment.] E CROSS-LISTINGS [CITED» GCNHA Monograph 8: page xxx]			
Stanton, W	lliam				
1991	1.205	American scientific exploration, 1803-1860 : manuscripts in four Philadelphia libraries. Philadelphia: American Philosophical Society, 140 pp. (American Philosophical Society Library Publication No. 15.) [See "Sitgreaves' Expedition Down the Zuni and Colorado Rivers: 1851", pp. 92-93.]			
Stark, Pete	er L.				
1989	1.149	A cartobibliography of separately published U.S. Geological Survey special maps and river surveys. Western Association of Map Libraries, Occasional Paper 12, 336 pp. E CROSS-LISTINGS [CITED» GCNHA Monograph 8: page xxx] FQ31:57			
2020	1.420	Names, boundaries, and maps: A resource for the historical geography of the National Forest System of the United States : the Southwestern Region (Region Three). [No imprint], 272 pp. [U.S. Forest Service.]			
Stevens, H	enry				
1870	1.417	(ED., INTRODUCTION, NOTES) Bibliotheca historica. Or a catalogue of 5000 volumes of books and manucripts relating chiefly to the history and literature of North and South America among which is included the larger proportion of the extraordinary library of the late Henry Stevens Senior of Barnet Vt founder and first president of the Vermont Historical and Antiquarian Society[;] the whole comprising such a collection of ancient and modern books rich and rare useful and common as seldom occurs for sale in any country including many titles never before recorded in an American catalogue. Edited with introduction and notes by Henry Stevens GMB FSA etc[,] sometimes student in Yale College now residing in London at 4 Trafalgar Square. To be sold by auction by Messrs Leonard & Co at their Library Sales Room N ^o 50 Bromfield Street in Boston Boston: H. O. Houghton and Co. (Riverside Press, Cambridge), 234 pp. [Wrapper title: Bibliotheca Historica : Stevens : [text in Latin and Greek] : 1870 : price ten dimes : large paper two dollars.]			

PART 1. BIBLIOGRAPHICAL PUBLICATIONS FOR THE GRAND CANYON AND LOWER COLORADO RIVER REGIONS

Sturgeon, Melanie				
1999	(COMPILER) Arizona Department of Library, Archives and Public Records. <i>In:</i> Grand Canyon and Colorado River collections. <i>ConservatioNews</i> (Arizona Paper and Photograph Conservation Group Newsletter), 19(2) (Spring): [4-5].			
Swanton, V	V. I.			
1929	1.151	(COMPILER) List of Congressional reports on the Colorado River. In reference files, Washington Office, Bureau of Reclamation, June 30, 1929. <i>New Reclamation Era</i> , 20(8) (August): 126-127.		
1931 1.152 (COMPILER) List of Congressional reports on the Colorado River. In reference Washington Office, Bureau of Reclamation, June 30, 1929. <i>In:</i> Colorado Rive Commission of California, <i>Colorado River and the Boulder Canyon Project : In</i> <i>and physical facts in connection with the Colorado River and Lower Basin</i> <i>development.</i> Sacramento, California: California State Printing Office, pp. 37 [Reprinted from Swanton (1929).]				

Τ

Taylor, Dwight W.

1970	1.153	West American freshwater Mollusca, 1: Bibliography of Pleistocene and Recent species. San Diego Society of Natural History, Memoir 4, 73 pp. CROSS-LISTINGS (CITED» GCNHA Monograph 8: page xxx)
1975	1.154	Index and bibliography of late Cenozoic freshwater Mollusca of western North America. Claude W. Hibbard Memorial Volume 1. <i>University of Michigan, Papers on</i> <i>Paleontology</i> , (10), 384 pp. <pre></pre>

Tellman, Barbara; Yarde, Rick; AND Wallace, Mary G.

1995 1.155 Where to find information about the history of Arizona rivers (a computerized bibliography). University of Arizona, College of Agriculture, Water Resources Research Center, Issue Paper 17, 3.5-inch diskette (DOS format), text 24 pp. [Several versions. Diskette label includes, "A computerized bibliography using Papyrus Retriever™".]

Terek, Eugenie

1952 1.206 Scienti	ific expeditions. Jamaica, Ne	w York: Queens Borough F	ublic Library, 176 pp.
--------------------	-------------------------------	--------------------------	------------------------

PART 1. BIBLIOGRAPHICAL PUBLICATIONS FOR THE GRAND CANYON AND LOWER COLORADO RIVER REGIONS

Thomas, Marcia L.			
2004	1.223	John Wesley Powell : an annotated bibliography. Westport, Connecticut: Praeger Publishers, 256 [259] pp. (Bibliographies and Indexes in American History, 49.)	
Thomas, W.	H., AND G	aines, S. R.	
1983	1.250	Algae from the arid southwestern United States: An annotated bibliography : a subcontract report. Golden, Colorado: Solar Energy Research Institute, for U.S. Department of Energy, 136 pp. (Contract No. EG-77-C-01-4042, Subcontract No. XK-09111-1. SERI/TR-231-1947.)	
Torres Lanz	as, Pedro		
1900	1.389	Reclación descriptiva de los mapas, planos, &, [sic] de México y floridas existentes en el Archivo General de Indias. Sevilla: El Mercantil, 2 volumes, 223, 201 pp. [In Spanish.]	
Trapp, Richa	ard A.		
1997	1.156	(COMPILER) Bibliography of uranium- and copper-bearing breccia pipes on or near the Colorado Plateau of Arizona. <i>Arizona Geological Survey, Open-File Report 97-13</i> , 11 pp. [Extracted from AZGEOBIB computerized bibliographical database (see Trapp <i>et al.</i>).]	
Trapp, Richa	ard A.; Sch	nmidt, Nancy; Reynolds, S. J.; AND Horstman, K. C.	
1995	1.157	AZGEOBIB, Version 2.0: A list of references on the geology of Arizona. <i>Arizona Geological Survey, Open-File Report 95-4</i> , 326 pp. and 3.5-inch diskette in pocket.	
1996	1.158	AZGEOBIB, Version 2.1: A list of references on the geology of Arizona. <i>Arizona Geological Survey, Open-File Report 96-1</i> , 336 pp. and four 3.5-inch diskettes.	
Tucker, Mar	у		
NO DATE	1.159	Books of the Southwest : a general bibliography. New York: J. J. Augustin Publisher, 105 pp. [Library of Congress gives date 1937.]	
Turney, Jacl	k R., AND E	Ilis, Harold H.	
1962	1.304	(COMPILERS) State water-rights laws and related subjects; a bibliography. U.S. Department of Agriculture, Economic Research Service, Farm Economics Division, Miscellaneous Publication 921, 199 pp.	

PART 1. BIBLIOGRAPHICAL PUBLICATIONS FOR THE GRAND CANYON AND LOWER COLORADO RIVER REGIONS

U

U.S. Bureau of Land Management

19621.357Public lands bibliography.Washington, D.C.: U.S. Government Printing Office, 106pp.

U.S. Bureau of Reclamation

NO DATE 1.368 Selected bibliography of articles dealing with the design and construction of Boulder Dam and Grand Coulee Dam. Washington, D.C.: U.S. Bureau of Reclamation. [Ca. 1940.] [Mimeographed. "122535" on each leaf.] [Boulder Dam, pp. 1-2; nineteen items listed in chronological order, 1930-1935. Paginations of cited items not indicated.]

U.S. Bureau of Reclamation, Economics and Resource Planning

2011	1.270	Economics and related literature—Glen and Grand Canyon : Colorado River Storage
		Project, Arizona. Denver: U.S. Bureau of Reclamation, Economics and Resource
		Planning, Denver Technical Service Center, 20 pp. [For a newer ed. see Harpman
		(2014, ITEM NO. 1.317).]

U.S. Energy Research and Development Administration, Technical Information Center

1976	1.308	Geothermal resources exploration and exploitation : a bibliography. [No place]: U.S.
		Energy Research and Development Administration, Technical Information Center,
		SEPARATELY PAGINATED SECTIONS [634 pp. total]. (TID-3354-R1.)

U.S. Library of Congress

1913	1.160	Lower California: A bibliographical list. Library of Congress, Division of Bibliography,
		13 pp.
		■ CROSS-LISTINGS CITED» GCNHA Monograph 2: page 41 CITED» GCNHA
		Monograph 8: page xxviii

U.S. Library of Congress, Copyright Office

1914	1.289	[Copyright entry for <i>Through the Grand Canyon from Wyoming to Mexico</i> , by Ellsworth Leonardson Kolb (1914).] <i>U.S. Copyright Office, Catalogue of Copyright Entries</i> , Part 1: Books, Group 1, New Series, 11(125): 1096.
1942	1.290	[Renewal of copyright for <i>Through the Grand Canyon from Wyoming to Mexico</i> , by Ellsworth Leonardson Kolb (1914).] <i>U.S. Copyright Office, Catalog of Copyright Entries</i> , Part 1, Group 1, Books, New Series, 39(6): 173.

PART 1. BIBLIOGRAPHICAL PUBLICATIONS FOR THE GRAND CANYON AND LOWER COLORADO RIVER REGIONS

U.S. National Archives and Records Service

1952	1.253	Geographical exploration and topographical mapping by the United States
		government, 1777-1952 : catalog. Washington, D.C.: U.S. National Archives and
		Records Service, 52 pp.

U.S. National Park Service

1941	1.162	A bibliography of the national parks and monuments west of the Mississippi River.
		Volume 2. Washington, D.C.: U.S. National Park Service (compiled at the Western
		Museum Laboratories of the National Park Service with assistance provided by the
		Work Projects Administration and the Civilian Conservation Corps). [Boulder Dam
		Recreation Area, pp. 1-2; Grand Canyon, pp. 3-131; southwestern national
		monuments, p. 132.]
		CROSS-LISTINGS CITED» GCNHA Monograph 8: page xxviii

U.S. National Park Service, Intermountain Region, Museum Services Program

2007	1.343	Southwestern National Monuments : Monthly Reports, 1918-1956, index : finding aid : ACC WACC-01404, CAT WACC 21119. Tucson: U.S. National Park Service, Intermountain Region, Museum Services Program, 430 pp. ("The Western Archeological and Conservation Center (WACC) was the original Office of Record for the Southwestern National Monuments until 1942. Materials were found in collections at WACC.") ("This collection was processed, indexed, and cataloged at the Intermountain Region Museum Services Program by Valerie Phillips in 2006 and 2007.")
2007	1.372	Southwestern National Monuments : Monthly Reports, 1918-1956 : index : WACC ACC-01404, WACC CAT. 21119. Tucson: U.S. National ark Service, Intermountain Region, Museum Services Program, 261 pp.
2008	1.344	Southwestern National Monuments : archival records, 1920-1975, Archival Record Group 10 : finding aid : ACC WACC-00681, CAT WACC 3184. Tucson: U.S. National Park Service, Intermountain Region, Museum Services Program, 174 pp. ("This collection contains the records from the Southwestern National Monuments collection currently stored at the Western Archeological and Conservation Center (WACC) in Tucson, Arizona.") ("This collection was processed and cataloged at the Intermountain Region Museum Services Program by Maurya Smith during December, 2007 and January and February, 2008.")

University Microfilms

1977	1.163	North American Indians: A dissertation index.	Ann Arbor, Michigan: University
		Microfilms, 169 pp.	

University of Arizona, Office of Arid Lands Studies, Staff

1973	1.292	Exploration and exploitation of geothermal resources in arid and semiarid lands; a
		literature review and selected bibliography. Arid Lands Resource Information Paper 2
		(University of Arizona, Office of Arid Lands Studies), 119 pp.

PART 1. BIBLIOGRAPHICAL PUBLICATIONS FOR THE GRAND CANYON AND LOWER COLORADO RIVER REGIONS

Uricoechea, E. [Uricoechea, Ezequiel]

1860	1.364	Mapoteca Colombiana. Coleccion de los títulos de todos los mapas, planos, vistas etc. relativos á la América Española, Brasil é islas adyacentes. Arreglada cronologicamente i precedida de una introduccion sobre la historia cartográfica de América. Lóndres: Trübner y C ^{ia} , 215 pp. [In Spanish.]
2002	1.365	Mapoteca Colombiana. Coleccion de los títulos de todos los mapas, planos, vistas etc. relativos á la América Española, Brasil é islas adyacentes. Arreglada cronologicamente i precedida de una introduccion sobre la historia cartográfica de América. Mansfield Centre, Connecticut: Martino Publishing, 215 pp. [Facsimile reprinting of Uricoechea (1860, ITEM NO. 1.364).] [In Spanish.]

V

Van Tyne, J	Van Tyne, J.		
1954	1.309	Grand Canyon Natural History Association. Natural History Bulletin. No. 1-, June 1935 <i>In:</i> Underwood, Margaret Hanselman, <i>Bibliography of North American minor natural history serials in the University of Michigan Libraries.</i> Ann Arbor, Michigan: University of Michigan Press, p. 80.	
Vinson, Mic	chael		
1989	1.164	Motoring tourists and the scenic West, 1903 to 1948. Dallas, Texas: De Golyer Library, Southern Methodist University, 42 pp. <pre> CROSS-LISTINGS CITED> GCNHA Monograph 8: page xxx </pre>	
Voth, Haze	l Hunt		
1938	1.165	 (COMPILER) A general index to Grand Canyon Nature Notes 1926-1935. Berkeley, California: U.S. National Park Service, 29 pp. = CROSS-LISTINGS CITED» GCNHA Monograph 2: page 119 CITED» GCNHA Monograph 8: page xxviii FQ20:442 	
Voth, Haze	l Hunt, AND	Gill, Harold	
1939	1.166	Grand Canyon National Park : a bibliography. U.S. National Park Service, 114 pp. ≡ CROSS-LISTINGS CITED» GCNHA Monograph 8: page xxviii FQ20:443	

PART 1. BIBLIOGRAPHICAL PUBLICATIONS FOR THE GRAND CANYON AND LOWER COLORADO RIVER REGIONS

W

Wagner, Henry R.

1917	1.167	[Bibliography of printed works in Spanish relating to those portions of the United States which formerly belonged to Mexico.] [Santiago, Chile: La Impr. Diener], 43 pp. [<i>Fide</i> Library of Congress catalogue, LCCN 18-17569.]
1921	1.168	The Plains and the Rockies : a bibliography of original narratives of travels and adventures, 1800-1865. San Francisco: John Howell, 193 pp. [Storm (1968, p. 684) notes, "Limited to 50 copies, extra-illustrated."] E CROSS-LISTINGS STORM 4505
1924	1.169	The Spanish Southwest, 1542-1794 : an annotated bibliography. Berkeley, California: [J. J. Gillick and Co., Inc.], 302 pp.
1931	1.404	The manuscript atlases of Battista Agnese. <i>Bibliographical Society of America, Papers</i> , 25:1-110.
1937	1.170	<i>The Spanish Southwest, 1542-1794 : an annotated bibliography.</i> Albuquerque: The Quivera Society, 2 volumes.
1967	1.171	The Spanish Southwest, 1542-1794 : an annotated bibliography. New York: Arno Press, 2 volumes, 553 pp. [Reprint of Wagner (1937).]

Wagner, Henry R., AND Camp, Charles L.

1953	1.172	The Plains and the Rockies : a critical bibliography of exploration, adventure and travel in the American West, 1800-1865. Columbus, Ohio: Long's College Book Co., De Luxe Edition, 601 pp. ≡ CROSS-LISTINGS STORM 4506
1982	1.173	The Plains and the Rockies : a critical bibliography of exploration, adventure and travel in the American West, 1800-1865. Fourth edition, revised, enlarged and edited by Robert H. Becker. San Francisco: John Howell—Books, 745 pp.

Wallace, Andrew

1965	1.269	(ED.) Sources and readings in Arizona history : a checklist of literature concerning
		Arizona's past (decorations by Anne Merriman Peck). Tucson: Arizona Pioneers'
		Historical Society, 181 pp. [1,500 copies produced.]
		■ CROSS-LISTINGS FQ19:643 FQ20:448 FQ27:211

Walsworth, Bertha L.

19221.174The Colorado River and its tributaries: A bibliography of books, magazine articles, and
government documents in the Riverside Public Library. Riverside, California:
[Riverside Public Library], 132 pp. [Mimeographed? Paginated and unpaginated

PART 1. BIBLIOGRAPHICAL PUBLICATIONS FOR THE GRAND CANYON AND LOWER COLORADO RIVER REGIONS

е

Warman, Philip C.

1901	1.266	Catalogue and index of the publications of the United States Geological Survey, 1880- 1901. U.S. Geological Survey, Bulletin 177. <pre> CROSS-LISTINGS THOMAS 979 </pre>
1903	1.267	Catalogue of the published writings of John Wesley Powell. <i>Washington Academy of Sciences, Proceedings</i> (Washington, D.C.), 5: 131-187. ECROSS-LISTINGS THOMAS 980

Weimer-McMillion, Becky; Tingley, Susan L.; AND Schilling, John

1983	1.263	Bibliography of Nevada geology and mineral resources through 1980; an alphabetical
		listing by author. Nevada Bureau of Mines and Geology, Special Publication 7, 184 pp.

Wells, John W., AND White, George W.

1958	1.341	Biographies of geologists. Ohio Journal of Science, 58(5): 285-298. [Bibliography.
		See Grand Canyon, John Wesley Powell, in passing, p. 285; Powell, p. 295.]

Welty, John W., AND Chenoweth, William L.

1989	1.175	Bibliography for metallic mineral districts in Apache, Coconino, and Navajo Counties,
		Arizona. Arizona Geological Survey, Circular 28, 47 pp.
		CROSS-LISTINGS CITED» GCNHA Monograph 8: page xxx

Welty, John W.; Roddy, Michael S.; Alger, Christopher S.; AND Brabb, Earl E.

19881.274Bibliography of Arizona landslide maps and reports. Arizona Geological Survey, Open-
File Report 88-14, 13 pp.

Wengerd, Sherman A., AND King, Mary E.

 1952
 1.176
 Geological bibliography of the Four Corners region. In: Geological symposium of the Four Corners region. [Durango, Colorado]: Four Corners Geological Society, pp. 133, 135, 137, 139, 141, 143, 145.

 E CROSS-LISTINGS |CITED» GCNHA Monograph 8: page 3-116|

Wheat, Carl Irving

19571.377Mapping the Transmississippi West, 1540-1861. Volume One. The Spanish entrada to
the Louisiana Purchase, 1540-1804. San Francisco: Institute of Historical
Cartography, xiv, 264 pp. (Printed by Grabhorn Press, San Francisco.)

PART 1. BIBLIOGRAPHICAL PUBLICATIONS FOR THE GRAND CANYON AND LOWER COLORADO RIVER REGIONS

[Bibliocartography, pp. 187-254.] [For a combined index for all volumes see Seavey (1992, ITEM NO. 2.5737).]

≡ CROSS-LISTINGS FQ31:65 [5 volumes] FQ32:211 [5 volumes]

- 1959 1.379 Mapping the Transmississippi West, 1540-1861. Volume Three. From the Mexican War to the boundary surveys, 1846-1854. San Francisco: Institute of Historical Cartography, xiii, 349 pp. (Printed by Taylor and Taylor, San Francisco.) [Bibliocartography, pp. 249-338.] [For a combined index for all volumes see Seavey (1992, ITEM NO. 2.5737).]

■ CROSS-LISTINGS FQ31:65 [5 volumes]

1960 1.380 Mapping the Transmississippi West, 1540-1861. Volume Four. From the Pacific railroad surveys to the onset of the Civil War, 1855-1860. San Francisco: Institute of Historical Cartography, xiii, 260 pp. (Printed by Taylor and Taylor, San Francisco.) [Bibliocartography, pp. 197-251.] [For a combined index for all volumes see Seavey (1992, ITEM NO. 2.5737).]

■ CROSS-LISTINGS FQ31:65 [5 volumes]

- 1963 1.381 Mapping the Transmississippi West, 1540-1861. Volume Five. From the Civil War to the Geological Survey. Part One. San Francisco: Institute of Historical Cartography, pp. i-xviii, 1-222. (Printed by Taylor and Taylor, San Francisco.) ["Although the limiting dates for the whole work are 1540-1861, as set forth on the title page, I have found it desirable . . . to consider a number of maps published after the stated dates. In fact, this volume contains a rather extended discussion of significant maps published all through the 1860's, and a final chapter touches upon various notable maps of the 1870's—and even a few of still later date, down to 1884—which one way or another round out the work." (Part One, p. xi)] [Bibliocartography appears in Part Two.] [For a combined index for all volumes see Seavey, Charles A. (1992).]
- 1963 1.382 Mapping the Transmississippi West, 1540-1861. Volume Five. From the Civil War to the Geological Survey. Part Two. San Francisco: Institute of Historical Cartography, pp. 223-487. [Bibliocartography, pp. 373-442.] [For a combined index for all volumes see Seavey (1992, ITEM NO. 2.5737).] ≡ CROSS-LISTINGS FQ31:65 [5 volumes] THOMAS 789
- NO DATE 1.383 Mapping the Transmississippi West, 1540-1861. Storrs-Mansfield, Connecticut: Maurizio Martino, and Parsippany, New Jersey: About Books, 5 volumes in 6. [1995?] [Reprint of the volumes originally published 1957-1963 by Institute of Historical Cartography. "This reprint is strictly limited to 350 copies" (title-page verso).] [For a combined index for all volumes see Seavey (1992, ITEM NO. 2.5737).]
- 2004 1.384 Mapping the Transmississippi West, 1540-1861. Volume One, 1540-1804, and Volume Two, 1805-1845. Mansfield Centre, Connecticut: Martino Publishing. [Spine title.] [State 1: 2 volumes in 1.] [Facsimile reproduction of Wheat (1957, 1958) reduced to quarto. Includes title-page for Martino followed by original title-page for Institute of Historical Cartography.] [For a combined index for all volumes see Seavey (1992, ITEM NO. 2.5737).]

PART 1. BIBLIOGRAPHICAL PUBLICATIONS FOR THE GRAND CANYON AND LOWER COLORADO RIVER REGIONS

White, David	d A.	
1970	1.351	Interbasin diversion of water: An annotated bibliography. Lubbock, Texas: Texas Tech University, Water Resources Center, for Water, Inc., 323 pp. (WRC 70-2.) [International in scope.]
Whetstone,	George A.	
NO DATE	1.388	Mapping the Transmississippi West, 1540-1861. Volume IV (1855-1860), Volume V: Part One (The Civil War to the Geological Survey), Volume V: Part Two (The Civil War to the Geological Survey). Mansfield Centre, Connecticut: Martino Publishing. [Cover title.] [State 2 of 2004 ed., "Copyright 2004", "Two-Volume Reprint Edition" (Martino title-page verso): 3 volumes in 1.] [After 2004.] [Facsimile reproduction of Wheat (1960, 1963) reduced to quarto. Includes title-page for Martino followed by original title-page for Institute of Historical Cartography.] [There are no folding plates in the original Volumes IV, V.] [An on-demand publication.] [For a combined index for all volumes see Seavey (1992, ITEM NO. 2.5737).]
NO DATE	1.387	Mapping the Transmississippi West, 1540-1861. Volume I (1540-1804), Volume II (1804-1845), Volume III (1846-1854). Mansfield Centre, Connecticut: Martino Publishing. [Cover title.] [State 2 of 2004 ed., "Copyright 2004", "Two-Volume Reprint Edition" (Martino title-page verso): 3 volumes in 1.] [After 2004.] [Facsimile reproduction of Wheat (1957, 1958, 1959) reduced to quarto, but omits the folding plates, which are in Volume I between pp. 188/189 (WHEAT 157), in Volume II between pp. 56/57 (WHEAT 316) and 128/129 (WHEAT 398), and in Volume III between pp. 118/119 (WHEAT 764). Includes title-page for Martino followed by original title-page for Institute of Historical Cartography.] [An on-demand publication.] [For a combined index for all volumes see Seavey (1992, ITEM NO. 2.5737).]
2004	1.386	Mapping the Transmississippi West, 1540-1861. Volume Five, Civil War to the Geological Survey. Mansfield Centre, Connecticut: Martino Publishing. [Spine title.] [State 1: 2 volumes in 1.] [Facsimile reproduction of Wheat (1963) reduced to quarto. Includes title-page for Martino followed by original title-page for Institute of Historical Cartography.] [For a combined index for all volumes see Seavey (1992, ITEM NO. 2.5737).]
2004	1.385	Mapping the Transmississippi West, 1540-1861. Volume Three, 1846-1854, and Volume Four, 1855-1860. Mansfield Centre, Connecticut: Martino Publishing. [Spine title.] [State 1: 2 volumes in 1.] [Facsimile reproduction of Wheat (1959, 1960) reduced to quarto. Includes title-page for Martino followed by original title-page for Institute of Historical Cartography.] [For a combined index for all volumes see Seavey (1992, ITEM NO. 2.5737).]

1996	1.177	(COMPILER, ED.) News of the Plains and Rockies, 1803-1865: Original narratives of
		overland travel and adventure selected from the Wagner–Camp and Becker
		bibliography of western Americana—Volume 1 (A: Early explorers, 1803-1812, B: Fur
		hunters, 1813-1847). Spokane, Washington: A. H. Clark, 456 pp.

White, Natalie D., AND Fields, Randall L.

19841.178Bibliography of water-resources reports for Arizona through 1982. Tucson: U.S.
Geological Survey Special Report, prepared in cooperation with the Arizona

PART 1. BIBLIOGRAPHICAL PUBLICATIONS FOR THE GRAND CANYON AND LOWER COLORADO RIVER REGIONS

Department of Water Resources, printed in cooperation with University of Arizona,	
College of Agriculture, 152 pp.	

Whittaker, David J.			
1992	1.179	A selected bibliography on the history of Utah's Dixie and adjacent areas. Prepared for the Mormon History Association Annual Conference, St. George, Utah, May 14-17, 1992, 11 pp.	
Wilson, Eld	red D.		
1939	1.180	Bibliography of the geology and mineral resources of Arizona. Arizona Bureau of Mines Bulletin 146, Geology Series (13); University of Arizona, Bulletin, 10(2): 1-164. ≡ CROSS-LISTINGS CITED» GCNHA Monograph 8: page 3-95 FQ8:459 FQ12:498 FQ12B:217	
Winship, G	eorge Parke	er	
1896	1.181	A list of works useful to the student of the Coronado expedition. <i>In:</i> The Coronado expedition, 1540-1542. <i>U.S. Bureau of Ethnology, 14th Annual Report</i> , Part 1, pp. 599-613.	
Winsor, Jus	stin		
1883	1.399	The Kohl Collection of early maps. Belonging to the Department of State, Washingtor U.S.A. <i>Harvard University Bulletin</i> , 3(3)(26) (October): 171-176. [Part 1 of 4; between parts text is interrupted in mid-sentence.]	
1884	1.400	[The Kohl Collection of early maps. Belonging to the Department of State, Washington, U.S.A. (continued).] <i>Harvard University Bulletin</i> , 3(4)(27) (January): 234-239. [Part 2 of 4; between parts text is interrupted in mid-sentence.]	
1884	1.401	[The Kohl Collection of early maps. Belonging to the Department of State, Washington, U.S.A. (continued).] <i>Harvard University Bulletin</i> , 3(5)(28) (May): 301- 305. [Part 3 of 4; between parts text is interrupted in mid-sentence.]	
1884	1.402	[The Kohl Collection of early maps. Belonging to the Department of State, Washington, U.S.A. (continued).] <i>Harvard University Bulletin</i> , 3(6) (October): 365-374. [Part 4 of 4; between parts text is interrupted in mid-sentence.]	
1886	1.260	The Kohl Collection of maps relating to America. <i>Harvard University Library, Bibliographical Contributions</i> , (19), 70 pp.	
1904	1.403	The Kohl Collection (now in the Library of Congress) of maps relating to America. A reprint of Bibliographical Contribution Number 19 of the Library of Harvard University, with index by Philip Lee Phillips. Washington, D.C.: U.S. Government Printing Office, 189 pp. [Reprint of Winsor (1886, ITEM NO. 1.260).]	

PART 1. BIBLIOGRAPHICAL PUBLICATIONS FOR THE GRAND CANYON AND LOWER COLORADO RIVER REGIONS

Wright, Phy	/llis L.; Tra	pp, Richard A.; Reynolds, Stephen J.; Richard, Stephen M.; AND Peirce, H. Wesley
1985	1.182	Theses and dissertations on Arizona geology, 1891-1978. Arizona Geological Survey, Open-File Report 85-10, pp. i-vii, 1-56, A1-A58, B1-B19. <pre></pre>
		Y
Yale, Charle	es	
1954	1.198	Special list no. 6. The Colorado River and the Grand Canyon. November 1954. Pasadena, California: Charles Yale, Bookseller, [6] pp. [Mimeographed catalogue.]
Yates, Rich	ard, AND Ma	arshall, Mary
1074	1 100	

1974	1.183	The Lower Colorado River: A bibliography. (Introduction by Odie B. Faulk.) Yuma,
		Arizona: Western Arizona College Press, 153 pp.
		■ CROSS-LISTINGS CITED» GCNHA Monograph 8: page xxviii FQ1:114 FQ2:104
		FQ3:155 FQ4:176 FQ8:470 FQ9:643 FQ10:384 FQ10A:81 FQ11:451
		FQ12:506 FQ13:513 FQ14:161 FQ15:561 FQ17:545 FQ18:436 FQ20:476
		FQ23:353 FQ32:220
		■ REVIEWS AND NOTICES Sonnichsen, 1974, ITEM NO. 30.1278

Ζ

The Zamorano Club

19451.355The Zamorano 80 : a selection of distinguished California books made by members of
the Zamorano Club. Los Angeles: The Zamorano Club, 66 [67] pp. [500 numbered
copies.]

Zinn, George A., AND McClure, John

1915 1.302 Index to the Reports of the Chief of Engineers, U.S. Army (including the reports of the

• THE GRAND CANON •

PART 1

BIBLIOGRAPHICAL PUBLICATIONS

APPENDIX

CONTENTS AND ARRANGEMENTS OF EARLIER EDITIONS OF THIS BIBLIOGRAPHY

Contents and Arrangement of Bibliography of the Grand Canyon and the Lower Colorado River, 1540-1980 (Grand Canyon Natural History Association Monograph 2, 1981) [First Edition]

🖝 <u>GO ТО</u>

В

Fully Collated Pagination Sequence and Tab Placements for

Bibliography of the Grand Canyon and the Lower Colorado River (Grand Canyon Natural History Association Monograph 8, 1990) Second Edition and Supplement 1, 1992 [1993]

GO TO

Contents and Arrangement of


A Bibliography of the Grand Canyon and Lower Colorado River (www.grandcanyonbiblio.org, January 2000–2021) [Internet Edition]

👉 <u>GO TO</u>

GO TO VOLUME CONTENTS PAGE GO TO BIBLIOGRAPHY TABLE OF CONTENTS

PART 1. BIBLIOGRAPHICAL PUBLICATIONS APPENDIX. CONTENTS AND ARRANGEMENTS OF EARLIER EDITIONS OF THIS BIBLIOGRAPHY

Appendix to Part 1
SECTION A



1st edition, 1981, cover. Cover photograph by Dick Arentz.

PART 1. BIBLIOGRAPHICAL PUBLICATIONS APPENDIX. CONTENTS AND ARRANGEMENTS OF EARLIER EDITIONS OF THIS BIBLIOGRAPHY

A

Contents and Arrangement of


Bibliography of the Grand Canyon and the Lower Colorado River, 1540-1980 (Grand Canyon Natural History Association Monograph 2, 1981)

[First Edition]

Page number		
3	Pref	ace
4	Spe	cial Acknowledgment
6	List	of Referenced Periodicals
9	List	of Nonperiodic Serials
11	The	ses and Dissertations [list of institutions]
12	Abb	reviations
13	1.	Popular works on the Grand Canyon and the Colorado River, Including Accounts of the Early Spanish Expeditions
31	2.	The Lower Colorado River: Geography, Geology, Hydrology, AND Diversion Projects, Lake Mead to the Colorado Delta
33	3.	Geology of the Grand Canyon, its Paleozoic Strata Exposed Elsewhere, and the Regional Tectonic Setting. <i>Compiled by</i> George H. Billingsley, William J. Breed, Earle E. Spamer, Grace Keroher
85	4.	Biology and Ecology of the Grand Canyon
95	5.	Archaeology of the Grand Canyon
99	6.	History of Grand Canyon National Park
103	7.	The Native Americans of the Grand Canyon Region
107	8.	Maps and Charts Encompassing the Grand Canyon (Excluding Geologic and Topographic Maps)
109	9.	Grand Canyon Articles and Reports in The New York Times
117	10.	Miscellaneous

PART 1. BIBLIOGRAPHICAL PUBLICATIONS APPENDIX. CONTENTS AND ARRANGEMENTS OF EARLIER EDITIONS OF THIS BIBLIOGRAPHY

Appendix to Part 1 SECTION **B**



BIBLIOGRAPHY OF THE GRAND CANYON AND THE LOWER COLORADO RIVER From 1540

Supplement 1

Compiled by Earle E. Spamer with Daniel F. Cassidy and John Irwin

▲ 2nd edition, 1990, cover leaf [loose-leaf binder cover is identical except for the punch holes]

Illustration: "The Heart of Marble Canyon", from John Wesley Powell, The Canyons of the Colorado (The Chatauqua-Century Press, Meadville, Pennsylvania (p. 210 of the 1961 facsimile reprinting, The Exploration of the Colorado River and Its Canyons (Dover Publications, Inc., New York).

2nd edition, Supplement 1, 1992 [1993], cover leaf 🕨


Published by Grand Canyon Natural History Association Monograph 8 Supplement 1 1992 [1993]

papering

PART 1. BIBLIOGRAPHICAL PUBLICATIONS APPENDIX. CONTENTS AND ARRANGEMENTS OF EARLIER EDITIONS OF THIS BIBLIOGRAPHY



One of five 5¼-inch diskettes containing the 2nd edition (1990) in ASCII digital format. (A sixth diskette contains the Supplement, 1993.)



One of five microfiche cards containing the 2nd edition (1990). (A sixth fiche contains the Supplement, 1993.)

PART 1. BIBLIOGRAPHICAL PUBLICATIONS APPENDIX. CONTENTS AND ARRANGEMENTS OF EARLIER EDITIONS OF THIS BIBLIOGRAPHY



Fully Collated Pagination Sequence and Tab Placements for Bibliography of the Grand Canyon and the Lower Colorado River Second Edition (Grand Canyon Natural History Association Monograph 8, 1990) and Supplement 1, 1992 (1993)

Loose-leaf format in binder with tabs. Pagination sequence below reflects the fully collated binder.

Red bold print indicates components and pagination of 1990 edition

Blue regular print indicates the interleaved pages of *Supplement 1* [1993]

[Only one supplement was published. The bibliography was supersed by the Internet Edition online, January 2000 (see $\frac{Part C}{C}$ of this appendix).]

Page numbers

[I] to [II]	[Half-title and "Updates to this Bibliography" notice]
[i] to [ii]	[Title-page and copyright page]
ii-1 to ii-2	[Title-page and copyright page for Supplement 1]
[iii] to iv	Contents
iv-1 to iv-2	Contents and Filing Instructions. Supplement 1
v to vi	Foreword, by Louise M. Hinchliffe
vii to x	Preface [by Earle E. Spamer]
x-1	Preface to Supplement 1 [by Earle E. Spamer]
[x-2]	[Verse, by Earle E. Spamer (unsigned)]
xi to xii	Acknowledgements
xiii to xix	Serials and Periodicals [list of cited titles]
xx-1 to xx-4	Serials and Periodicals. Titles Cited in Supplement 1
xxi	Abbreviations
xxii	Citation Styles
xxiii	General Introduction, by Valerie Meyer
xxv to xxviii	Bibliographies of the Grand Canyon and the Lower Colorado River
	Introduction by Earle E. Spamer [unsigned], pp. xxv-xxvi
xxix to xxx	Bibliographies of the Grand Canyon and the Lower Colorado River. Supplement 1.
Reviews-1 to Reviews-3	Reviews
Corrigenda-1 to Corrigenda-10	Corrigenda [to 1990 edition]

PART 1. BIBLIOGRAPHICAL PUBLICATIONS APPENDIX. CONTENTS AND ARRANGEMENTS OF EARLIER EDITIONS OF THIS BIBLIOGRAPHY

TAB	1 Popular Works Contents and Arrangement of the 1990 2nd Edition and Supplement 1
[1-1] to 1-2	[Title-sheet and illustration]
1-3 to 1-52	Part 1. Popular Works About the Grand Canyon and the Lower Colorado River. Including Accounts of the Early Spanish Expeditions. With Special Sections on Guides to Hiking, Camping, and Road Travel, and Colorado River Guides
	Introduction by Richard Quartaroli, pp. 1-3 to 1-5
1-53 to 1-79	Part 1. Popular Works About the Grand Canyon and the Lower Colorado River. Including Accounts of the Early Spanish Expeditions. Supplement 1
1-Special Section 1-1 to 1-Special Section 1-3	Special Section 1. Guides to Hiking, Camping, and Road Travel in the Grand Canyon Region
1–Special Section 1–5 to 1–Special Section 1–8	Part 1. Special Section 1. Guides to Hiking, Camping, and Road and Air Travel in the Grand Canyon Region
1-Special Section 2-1	Special Section 2. Guides to the Colorado River
1-Special Section 2-3	Part 1. Special Section 2. Guides to the Colorado River. Supplement 1

	TAB 2 Lower Colorado River
[1-1] to 1-2	[Title-sheet and illustration]
2-3 to 2-23	Part 2. Geography, Geology, Hydrology, and Engineering Projects of the Lower Colorado River: Lake Mead to the Colorado River Delta. With a special section on Geologic Field Guides
	Introduction by Earle Spamer [unsigned], pp. 2-3 to 2-4
2-25 to 2-28	Part 2. Geography, Geology, Hydrology, and Engineering Projects of the Lower Colorado River: Lake Mead to the Colorado Delta. Supplement 1
2-Special Section-1	Special Section. Geologic Field Guides

PART 1. BIBLIOGRAPHICAL PUBLICATIONS APPENDIX. CONTENTS AND ARRANGEMENTS OF EARLIER EDITIONS OF THIS BIBLIOGRAPHY

ТАВ	Contents and Arrangement of the 1990 2nd Edition and Supplement 1
[3-1] to 3-2	[Title-sheet and illustration]
3-3 to 3-97	Part 3. Geology of the Grand Canyon. Including References on the Geographic Range of Grand Canyon Stratigraphic Units, Regional Structure and Tectonics, and the Cenozoic History of the Grand Canyon Region. With special sections on Geologic Field Guides and Geologic Maps. <i>Compiled by</i> George H. Billingsley, William J. Breed, Earle E. Spamer, and Grace Keroher. Revised and Updated by Earle E. Spamer.
	Introduction by Earle E. Spamer, pp. 3-3 to 3-11
3-99 to 3-117	Part 3. Geology of the Grand Canyon. Including References on the Geographic Range of Grand Canyon Stratigraphic Units, Regional Structure and Tectonics, and the Cenozoic History of the Grand Canyon Region. Supplement 1
3–Special Section 1–1 to 3–Special Section 1-4	Special Section 1. Geologic Field Guides to the Grand Canyon and the Colorado River
3-Special Section 1-5	Part 3. Special Section 1. Geologic Field Guides to the Grand Canyon and the Colorado River
3–Special Section 2–1 to 3–Special Section 2–5	Special Section 2. Geologic Maps
3–Special Section 2–7 to 3–Special Section 2–8	Part 3. Special Section 2. Geologic Maps. Supplement 1

	ТАВ	4 Biology & Ecology
[4-1] to 4-2	[т	itle-sheet and illustration]
4-3 to 4-30	Pa	nrt 4. Biology and Ecology of the Grand Canyon Region. Grand Canyon National Park and Colorado River Management Plans Compiled by Valerie Meyer
		Introduction by Lawrence E. Stevens, pp. 4-3 to 4-8
4-31 to 4-48	Pa	rt 4. Biology and Ecology of the Grand Canyon Region. Supplement 1
	ТАВ	5 Archaeology
[5-1] to 5-2	ТАВ	
[5-1] to 5-2 5-3 to 5-15	ТАВ [5 Archaeology
	ТАВ [5 Archaeology Title-sheet and illustration] art 5. Archaeology of the Grand Canyon Region. <i>Compiled by</i> Earle E.

PART 1. BIBLIOGRAPHICAL PUBLICATIONS

APPENDIX. CONTENTS AND ARRANGEMENTS OF EARLIER EDITIONS OF THIS BIBLIOGRAPHY

			Contents and					
	TAB	6 Native Americans	Arrangement of the 1990 2nd Edition					
[6-1] to 6-2		[Title-sheet and illustration]	and Supplement 1					
6-3 to 6-11		Part 6. Native Americans and the Grand Canyon. <i>Compiled by</i> Earle E. Spamer and Robert C. Euler						
		Introduction by Robert C. Euler, pp. 6-3 to 6-4						
6-13 to 6-14	Part 6. Native Americans and the Grand Canyon. Supplement 1							
	ТАВ							
	IAB	7 History						
[7-1] to 7-2		[Title-sheet and illustration]						
7-3 to 7-11		Part 7. History of Grand Canyon National Park						
7-13 to 7-19		Introduction <i>by</i> Dorothy A. House, pp. 7-3 to 7-5 Part 7. History of Grand Canyon National Park. Supplement 1						
	ТАВ	8 Maps & Charts						
[8-1] to 8-2		[Title-sheet and illustration]						
8-3 to 8-6		Part 8. Maps and Charts Encompassing the Grand Canyon (Excluding Geologic and Topographic Maps)	g					
		Introduction by Earle E. Spamer [unsigned], p. 8-3						
8-7		Part 8. Maps and Charts Encompassing the Grand Canyon (Excluding Geolo and Topographic Maps). Supplement 1	gic					
	TAD							
	TAB	9 Works for Young People						
[9-1] to 9-2		[Title-sheet and illustration]						
9-3 to 9-6		Part 9. Works for Young People						
9-7 to 9-8		Introduction by Earle E. Spamer [unsigned], p. 9-3 Part 9. Works for Young People. Supplement 1						
57.050		rare station to roung reopic. Supplement i						

PART 1. BIBLIOGRAPHICAL PUBLICATIONS

APPENDIX. CONTENTS AND ARRANGEMENTS OF EARLIER EDITIONS OF THIS BIBLIOGRAPHY

	ТАВ	10 Newspapers	Contents and Arrangement of the 1990 2nd Edition				
[10-1] to 10-2		[Title-sheet and illustration]	and				
10-3 to 10-8	Part 10. Newspapers of the Grand Canyon Region (with Suppleme						
		supplement for Yuma, Arizona)					
		Introduction by Earle E. Spamer [unsigned], p. 10-3					
10-9		Part 10. Newspapers of the Grand Canyon Region. Supplement 1					
	ТАВ						
	IAD	11 The New York Times					
[11-1] to 11-2		[Title-sheet and illustration]					
11-3 to 11-12	Part 11. Grand Canyon Articles and Reports in The New York Times						
		Introduction by Earle E. Spamer [unsigned], p. 11-3					
	ТАВ	12 Miscellaneous					
[12-1] to 12-2		[Title-sheet and illustration]					
12-3 to 12-10		Part 12. Miscellaneous Introduction by Earle E. Spamer [unsigned], p. 12-3					
12-5		1. Biographies and Biographical Memoirs					
12-5 to 12-6		2. Poetry and Verse					
12-6 to 12-7		3. Miscellaneous Art and Photography					
12-7 to 12-8		4. Audio-Visual Works (Films, Videotapes, Audiotapes, Rec	ordinas.				
		Slide Sets)					
12-8		5. Fiction					
12-8 to 12-10		6. Miscellanea					
12-11 to 12-22		Part 12. Miscellaneous. Supplement 1					
12-11		1. Biographies and Biographical Memoirs					
12-11		2. Poetry and Verse					
12-11 to 12-13		3. Miscellaneous Art and Photography					

4. Audio-Visual Works (Films, Videotapes, Compact Disks, Audiotapes, Analog Recordings, Slide Sets) 12-21 5. Fiction

12-21 to 12-22 6. Miscellanea

12-13 to 12-20

PART 1. BIBLIOGRAPHICAL PUBLICATIONS APPENDIX. CONTENTS AND ARRANGEMENTS OF EARLIER EDITIONS OF THIS BIBLIOGRAPHY

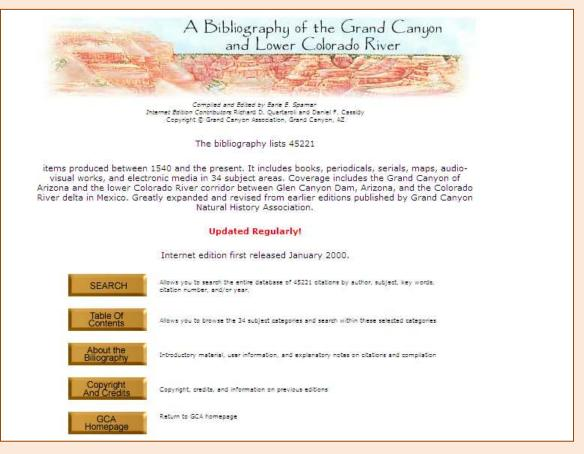


PART 1. BIBLIOGRAPHICAL PUBLICATIONS APPENDIX. CONTENTS AND ARRANGEMENTS OF EARLIER EDITIONS OF THIS BIBLIOGRAPHY



Contents and Arrangement of A Bibliography of the Grand Canyon and Lower Colorado River (www.grandcanyonbiblio.org) [Internet Edition, 2000–2021; discontinued]

Opening Screen



(image captured in August 2011; basic layout unchanged 2000–2021)

PART 1. BIBLIOGRAPHICAL PUBLICATIONS APPENDIX. CONTENTS AND ARRANGEMENTS OF EARLIER EDITIONS OF THIS BIBLIOGRAPHY

Contents and Arrangement of the *Internet Edition* 2000–2021

Search Screen

	A Bibliography and Lower	of the Gra Colorado I	nd Canyon River	
	TERM			
Search	Table of About the Contents Bibliography	Ceparight and Credits	GCA Honepage	
	Search the Bibliogr	aphy		
Years 1	to 2011 🗖 No D	ate 🗖 Unknown		
Author's Name		Smith		
Keywords ²		San Fri Peaks	incisco	
Subject	All Subjects		*	
Citation Number				
View	25 Results Per Page			
			Search	
year 1990 only, e citations which h absent. To search	the start and end year. To s enter "1990" to "1990". Chec lave no stated date or for wh only "No Date" or "Unknown s and leave the "from" year l	k "No Date" or "Un ich date informat 1" citations, check	ıknown" for ion is	
letters will search will be searched a being searched fo	s may use all lower-case lett n only for those capital lette: as a phrase. Do not use quota r also contains quotation ma tely different words, use "ar cannot type in diacritical m	rs. Words entered tion marks (unles arks). To find entr ad", "or", and "not"	as a phrase is the item ies	

(image captured in August 2011; basic layout unchanged 2000–2021, but information on keyword searches emended at several times)

PART 1. BIBLIOGRAPHICAL PUBLICATIONS APPENDIX. CONTENTS AND ARRANGEMENTS OF EARLIER EDITIONS OF THIS BIBLIOGRAPHY

> Contents and Arrangement of the *Internet Edition* 2000–2021

The following table of contents for the Internet Edition of the bibliography was copied from the online web page in 2011. It is largely unchanged from its first presentation in January 2000 and was designed by a former website provider for the Grand Canyon Association.

Compare this presentation to that for THE GRAND CANON (see <u>Detailed Contents Page</u>, Bibliography pages 4–7) to ascertain further changes that have been made to part titles and descriptions; including the removal of Parts 33 and 34, about which:

Part 33—"Other" Grand Canyons is no longer updated and is not included in THE GRAND CANON. That part, which tracked uses of "Grand Canyon" in other geographical locales, was removed as a matter of pragmatic bibliography, not truly pertaining to the Grand Canyon except through nomenclature and comparison, analogy, and metaphor. These separate lists, now greatly expanded, are now online as THE GRAND CANON Volume 3 (https://ravensperch.org).

Part 34—Miscellaneous Manuscripts was removed from this version of the bibliography in November 2003; it was also removed from the Internet Edition online. Originally, I had believed it was prudent to include manuscript materials that were *cited by other sources*, in order to include those records in the bibliography. However, this is not the purpose of the bibliography; tracking manuscript and other primary source materials is an entirely separate project, one for someone else to pursue. Only very selected manuscript materials are cited now, with explanation.

The Internet Edition was conceived as a searchable database, superseding the print editions of the bibliography and first posted to the Grand Canyon Association website in January 2000 with its own domain name, www.grandcanyonbiblio.org; and to that edition emendations and additions online were made frequently until mid-2015. It was removed in October 2021.

PART 1. BIBLIOGRAPHICAL PUBLICATIONS APPENDIX. CONTENTS AND ARRANGEMENTS OF EARLIER EDITIONS OF THIS BIBLIOGRAPHY

All hyperlink indicators in <u>blue</u> are *not active*. The text was captured from online screens.

Contents and Arrangement of the *Internet Edition* 2000–2021

TABLE OF CONTENTS

To search the full bibliography, go to the <u>search screen</u>. The links below will allow you to search individual portions of the bibliography.

BIBLIOGRAPHIES AND INDICES

1. BIBLIOGRAPHIES

Bibliographies and indices that include the Grand Canyon or the lower Colorado River region

Every bibliography and reference list has its good and bad points; each is designed to serve a different purpose and audience. The citations given here are those which relate directly to the Grand Canyon and lower Colorado River, or which include sufficient references on the region to make them a valuable supplementary or alternate contemporary resource to the present bibliography. Other bibliographies also extend their coverage beyond the limits of the present bibliography.

GENERAL AND SPECIAL INTEREST SUBJECTS

2. GENERAL

General, historical, and "popular" works, including regional geography, non-fictional literature, and biographical material relating to the Grand Canyon or the lower Colorado River corridor between Glen Canyon Dam, Arizona, and the Colorado River delta in Mexico

This part includes all literature that broadly addresses the Grand Canyon-lower Colorado River region as well as specifically focused literature. It includes material written for a popular audience as well as scholarly publications that deal at least in part with the Grand Canyon or the lower Colorado River. Material that may otherwise be classified as "Miscellaneous" is also in this part of the bibliography. Travel literature that is more travelogue in presentation is included in this part, but travel publications that are incremental guides to attractions and informational guides to accommodations and services will be found in **9. Travel**.

PART 1. BIBLIOGRAPHICAL PUBLICATIONS APPENDIX. CONTENTS AND ARRANGEMENTS OF EARLIER EDITIONS OF THIS BIBLIOGRAPHY

<u>3. NEW YORK TIMES</u> Grand Canyon articles and reports in *The New York Times* from 1857

The New York Times is widely available on microfilm. Its comprehensive and authoritative editorial view of national affairs, as well as its traditionally well-respected reporting, make it a useful resource on national perspectives of events and issues in the Southwest. The longevity of this newspaper also allows it to serve as a Grand Canyon-Colorado River bibliography back to the time of the first expeditions to the canyon by Joseph C. Ives (1857-1858) and John Wesley Powell (1869).

For book reviews, see **30. Reviews**.

4. MEMORIALS

Biographical memorials, necrologies, and obituary notices that refer to people of the Grand Canyon and lower Colorado River

To browse the memorials by name of the decedent instead of the author, see the separate file, <u>Memorials (By Name of Decedent)</u> [NOTE: This is a text file, not updated since January 2000.]

This part lists only obituary notices and commemorative or retrospective memorials. Such sketches are cited here only if the citationist refers to the Grand Canyon or the Colorado River. A few pertinent miscellaneous biographical sketches of persons prominent in the history of the area are also included. Traditional biographies as books and articles are listed in **2. General**. The name of the decedent is added to the end of the citation, with his or her dates where known.

5. VISION-IMPAIRED

Works produced especially for vision-impaired people

This part includes items specifically prepared for the visually impaired. These citations are from the Library of Congress Information System; some publications are available only to those meeting holding-agency eligibility criteria. Dates given are for the printed volume from which the special product was prepared, unless listed otherwise.

See 27. Audio Only for conventional audio recordings.

6. YOUTH

Non-fiction and fiction for younger audiences that includes the Grand Canyon or the lower Colorado River

This part includes all those works traditionally referred to as "juvenile"; it includes works that also can be categorized as appropriate for the "young adult". Both non-fiction and fiction are grouped together in order to provide complete, contiguous coverage in this special literary genre. If the context of the title does not clearly indicate whether the item is fiction or non-fiction, a notation is appended to explain it.

See 26. Audio-Visual for "juvenile"-category films.

PART 1. BIBLIOGRAPHICAL PUBLICATIONS APPENDIX. CONTENTS AND ARRANGEMENTS OF EARLIER EDITIONS OF THIS BIBLIOGRAPHY

7. FICTION

Fiction for adult audiences that includes the Grand Canyon or the lower Colorado River

This part lists only works of fiction, including folklore. However, special-interest subjects that can be considered by many to be works of fiction—such as those relating to UFOs and Creationist topics—are considered to belong either to "general" subjects or to the specific subject to which it purports to belong (*e.g.* Geology).

See 6. Youth for "juvenile" and "young adult" fiction.

8. VERSE

Poetry and verse about the Grand Canyon or the lower Colorado River

Publications that are both prose and verse are listed here as well as in Part 2. General.

9. TRAVEL

Informational guides to attractions and accommodations of hiking, camping, and land-, water-, and air-travel in the Grand Canyon region and the vicinity of the lower Colorado River (excluding Colorado River guides)

This part includes only those publications that provide route-finding information, seasonal data on accommodations, and time-limited information such as fees—specifically for lodging, restaurants, commercial recreational and educational opportunities, and scenic attractions.

See 2. General for essay-type guides that largely omit information on locations, fees, hours of operation, and other such time-limited information.

See 10. Colorado River Guides for travel guides to the Colorado River.

10. COLORADO RIVER GUIDES

Informational guides to travel on the Colorado River between Glen Canyon Dam, Arizona, and Mexico (excluding geological guides)

This part includes "strip maps" and other such specific guides for travelers.

LOWER COLORADO RIVER CORRIDOR SPECIAL INTEREST SUBJECTS

11. LOWER COLORADO—NATURAL HISTORY

Natural history and geography specifically about the lower Colorado River corridor below Grand Canyon — Lake Mead, Arizona–Nevada, to the Colorado River delta in Mexico

This part includes only those natural history and geography references that are restricted to the lower Colorado River corridor from Lake Mead to the delta. It includes hydrologic investigations of the river itself, as limited to this reach, including studies of that part of Lake Mead which has inundated the lower Grand Canyon. This part also lists natural history studies related to the Salton Sea.

See **2. General** for general and historical works pertaining to the lower Colorado River. See **13. Administration** for water-supply issues directly affecting Grand Canyon National Park. See **21. Geology** for surface-water supply documents pertaining to the Colorado River basin.

PART 1. BIBLIOGRAPHICAL PUBLICATIONS APPENDIX. CONTENTS AND ARRANGEMENTS OF EARLIER EDITIONS OF THIS BIBLIOGRAPHY

12. LOWER COLORADO—PROJECTS

Engineering projects and water management issues in the Colorado River corridor below Grand Canyon — Lake Mead, Arizona–Nevada, to the Colorado River delta in Mexico — and proposed projects in the Grand Canyon

This part includes all references that deal with the dams and support facilities in the lower Colorado River, from Hoover Dam to the delta. Also included are documents related to irrigation and flood-control measures in the lower Colorado River; among them are project-specific documents and articles about the Colorado River breakout and the inundation of the Salton sink. As a means to accommodate the literature on proposed dams and diversion structures inside the Grand Canyon, documents relating to them are included in this part.

GRAND CANYON REGION HUMAN AFFAIRS SUBJECTS

13. ADMINISTRATION

Administration of Grand Canyon National Park and adjacent federal lands (including that part of Glen Canyon National Recreation Area between Glen Canyon Dam and Lees Ferry, Arizona)

This part comprises items broadly relating to the administration of the national park and earlier administratively sectioned lands. But it lists more than documents pertaining to bureaucratic procedures and regulations. Also included here are references that pertain to land use practices affecting the politically defined unit; some items relating to historic structures; management documents derived from environmental studies on public lands; public comments on, and responses to, proposed and implemented studies and management decisions; and general articles and published opinions that relate to legislative issues affecting the protection, operation, and public use of the lands of the political unit.

For less similarly related items, see also:

14. Human Affairs for sociological, recreational, and economic analyses of visitation profiles, visitor experiences, and social concerns of authorized concessions in the national park, and for similar analyses of the impact of legislatively mandated operational changes to the economic and power supply mandates of Glen Canyon Dam
15. Health and Safety for issues relating to human health and safety, including those that discuss and contribute to administrative decisions on management issues

18. Environment—Physical Ecology for ecological studies that discuss and contribute to administrative decisions on management issues

19. Environment—Biological for ecological studies relating to management of living organisms

20. GCES for a consolidated listing of Glen Canyon Environmental Studies technical reports and related documents **21. Geology** for physical and geological studies of environment that discuss or contribute to administrative decisions on management issues

14. HUMAN AFFAIRS

Sociological, recreational, educational, and economic issues, commentaries, and analyses relating to the Grand Canyon region

This part lists analytical studies and reports that relate to socio-economic concerns, including visitor appreciation and social "quality of wilderness" studies, and items pertaining to teaching and instruction about the Grand Canyon and Colorado River.

For related items, see also:

13. Administration for public-lands overview and management decision documents that relate to recreation and aesthetics

PART 1. BIBLIOGRAPHICAL PUBLICATIONS

APPENDIX. CONTENTS AND ARRANGEMENTS OF EARLIER EDITIONS OF THIS BIBLIOGRAPHY

18. Environment—Physical Ecology for quantitative studies of environmental quality

20. GCES for a consolidated listing of Glen Canyon Environmental Studies technical reports and related documents

15. HEALTH AND SAFETY

Issues relating to human health and safety in the Grand Canyon or on the Colorado River through Grand Canyon

This part lists items relating to human health and safety in the national park and immediate vicinity. It also includes documents on accident investigations.

For related items, see also:

3. New York Times for pertinent accounts published in New York Times (e.g., aircraft accidents)

13. Administration for aspects of safety issues that have resulted in discussion or management decisions relating to federally administrated areas

17. Native Americans for material relating to Native American tribes and their relationship with the Grand Canyon after European contact

Environment—Physical Ecology for aspects of environmental monitoring of the physical environment
 GCES for a consolidated listing of Glen Canyon Environmental Studies technical reports and related documents

16. ARCHAEOLOGY

Archaeological history and research in the Grand Canyon region, including historical archaeology of nineteenth- and twentieth-century activities

This part includes items that relate to archaeological surveys of cultural artifacts and physical remains, from early human inhabitation of the Grand Canyon region to the remnants of recent historical (nineteenth- and twentieth-century) activities.

Also see **20. GCES** for a consolidated listing of Glen Canyon Environmental Studies technical reports and related documents

17. NATIVE AMERICANS

Native Americans of the Grand Canyon and issues relating to Native American activities in the canyon and in the national park

This part includes all documents that pertain to the Havasupai, who live within the physiographic Grand Canyon. Other Native American tribes are included in this part only with respect to their activities in the Grand Canyon, or with respect to their traditional or claimed heritage of the Grand Canyon.

See also:

2. General for publications of broader interest that relate at least in part to Native Americans and the Grand Canyon, including general travel items

16. Archaeology for publications relating to Native Americans prior to European contact, or to archaeological documentation of Native American heritage claims to the Grand Canyon

20. GCES for a consolidated listing of Glen Canyon Environmental Studies technical reports and related documents26. Audio-Visual for films and videos that relate at least in part to Native Americans and the Grand Canyon

PART 1. BIBLIOGRAPHICAL PUBLICATIONS APPENDIX. CONTENTS AND ARRANGEMENTS OF EARLIER EDITIONS OF THIS BIBLIOGRAPHY

GRAND CANYON REGION SCIENTIFIC SUBJECTS

18. ENVIRONMENT—PHYSICAL ECOLOGY

Physical, chemical, biophysical, and biochemical aspects of land, water, and atmospheric ecology, and historical aspects of environmental research, relating to the Grand Canyon region and the Colorado River corridor through the Grand Canyon

This part includes studies of biological ecology that are not organismically specific, and environmental studies that have been part of scientific investigations conducted for the purpose of management of public lands in the Grand Canyon region. This part also includes general articles that pertain to environmental issues in the Grand Canyon region.

For items pertaining to natural history in the lower Colorado River corridor, below Lake Mead, see **11. Lower Colorado River—Natural History** and **12. Lower Colorado River—Projects**.

For related items, see also:

13. Administration for items on policy input, management documents drafted as the result of environmental studies, and public comments on these documents

14. Human Affairs for economic and sociological impacts of dam operations and river flows

15. Health and Safety for human health issues of environment in Grand Canyon and on the Colorado River

20. GCES for a consolidated listing of Glen Canyon Environmental Studies technical reports and related documents

21. Geology for physical and geological environmental impacts

22. Hydrogeology for environmental impacts to the hydrogeological regime of the Colorado River

19. ENVIRONMENT—BIOLOGY

Organismal biology and biological investigations in the Grand Canyon region and the Colorado River corridor through the Grand Canyon

This part includes documents on biological censuses and the biology of animal, plant, and protist organisms as occurring in the Grand Canyon region. This part also includes biological reports and studies that have been part of scientific investigations conducted for the purpose of environmental management of public lands in the Grand Canyon region.

For items pertaining to natural history in the lower Colorado River corridor below Lake Mead, see:

11. Lower Colorado River—Natural History 12. Lower Colorado River—Projects

For related items, see also:

13. Administration for items on policy input and management documents drafted as the result of environmental studies and public comments on these documents

14. Human Affairs for economic and sociological impacts of dam operations and river flows

15. Health and Safety for human health issues of environment in Grand Canyon and on the Colorado River

20. GCES for a consolidated listing of Glen Canyon Environmental Studies technical reports and related documents

PART 1. BIBLIOGRAPHICAL PUBLICATIONS APPENDIX. CONTENTS AND ARRANGEMENTS OF EARLIER EDITIONS OF THIS BIBLIOGRAPHY

21. Geology for physical and geological environmental impacts22. Hydrogeology for environmental impacts to the hydrogeological regime of the Colorado River

20. GCES

Glen Canyon Environmental Studies technical reports and related documents produced under the monitoring and research programs of the Glen Canyon Dam Environmental Impact Statement as mandated by Congress (acmuiled by Richard D. Quarteroli)

(compiled by Richard D. Quartaroli)

Browse file only. Due to the unconventional format of these informational citations, they are not part of the searchable database. [NOTE: This is a text file, not updated since January 2000. The citations, however, have since been modified and included in the online database.]

The Glen Canyon Environmental Studies (GCES) were created to perform as an interagency body under the direction of the U.S. Department of the Interior, Bureau of Reclamation. This was in response to a congressional mandate to develop an Environmental Impact Statement on the effects of hydropower production at Glen Canyon Dam on the Colorado River and on the river's riparian community downstream through lower Glen Canyon and the Grand Canyon. The EIS also examined the potential impacts of management decisions on social and economic issues. The GCES went through two phases, and the EIS was completed in 1995. Also see **13. Administration** for various management issues and decisions related to the GCES.

The GCES was such an important part of the scientific and cultural study of the Grand Canyon, specifically in the previously little-studied Colorado River corridor, that the products of these studies are a bibliography in their own right. Many of the documents are interdisciplinary, thus also a justification for listing them separately, rather than in several places throughout this bibliography. Historians of science will also notice in this list that some of the subjects were reported in other scientific publications. A few of the reports were also released in their entirety as U.S. Geological Survey Open-File Reports or publications of the National Academy Press; these are itemized here. Most of the reports listed here, and voluminous supporting data, are archived at the Grand Canyon Monitoring and Research Center, Flagstaff, Arizona. Complete information for this list is still being compiled.

Enumerated entries following the sequence for this bibliography do not necessarily pertain to individual reports; some refer to study groups, various reports of which are archived.

21. GEOLOGY

Physical and historical geology of the Grand Canyon region (including groundwater hydrogeology but excluding hydrogeology of the Colorado River and other surface waters)

This part includes works about the geology and paleontology of the Grand Canyon (excluding the hydrogeologic regime of the Colorado River), stratigraphic studies of Grand Canyon's rock units beyond the canyon proper, studies of the structure and tectonics of southwestern North America where embracing the Grand Canyon region, historical investigations of the Cenozoic evolution of the Grand Canyon and the lower Colorado River, and modern groundwater studies of the region.

Also see:

 Lower Colorado—Natural History for geological works about the lower Colorado River region, Lake Mead, Arizona-Nevada, to the Colorado River delta in Mexico
 GCES for a consolidated listing of Glen Canyon Environmental Studies technical reports and related documents

PART 1. BIBLIOGRAPHICAL PUBLICATIONS APPENDIX. CONTENTS AND ARRANGEMENTS OF EARLIER EDITIONS OF THIS BIBLIOGRAPHY

22. Hydrogeology for materials relating to the hydrogeologic regime of the Colorado River through the Grand Canyon29. Computer Media for specialized products released for use in this environment

22. HYDROGEOLOGY

Hydrogeology of the Colorado River and tributary surface waters in the Grand Canyon — including hydraulic investigations of the river, sedimentary studies in the river corridor, surface-water resources, and hydrogeological investigations relating to proposed engineering projects in the river corridor between Glen Canyon Dam and Lake Mead

This part encompasses all physical studies of the water flow (hydrology) of the Colorado River, applied research on its carried sediment, and the effects of the river's flow on the distribution of sediment on the banks of the river.

Also see:

13. Administration for items on policy input and management documents drafted as the result of environmental studies of the Colorado River

18. Environment—Physical Ecology for items relating to physical ecology as affected by the Colorado River through the Grand Canyon

19. Environment—Biology for items relating to biological ecology as affected by the Colorado River through the Grand Canyon

20. GCES for a consolidated listing of Glen Canyon Environmental Studies technical reports and related documents **21. Geology** for items relating to groundwater hydrology and climatic studies with hydrological applications

23. GEOLOGICAL GUIDES

Geological field guides and road logs for the Grand Canyon and vicinity, and the Colorado River corridor between Glen Canyon Dam, Arizona, and Mexico

This part includes all publications that are intended to serve as geological field guides to routes and specific localities in the Grand Canyon and vicinity. Included among them are all geological guides to the Colorado River through the Grand Canyon.

See 10. Colorado River Guides for base maps and general guides to the Colorado River.

24. GEOLOGIC MAPS

Separately published geologic and special topographic maps of the Grand Canyon region

This list includes only separately published maps, and atlas sheets. For a more comprehensive index to all published geologic maps to 1992 that includes those that were published as figures within publications, see in:

Spamer, Earle E. 1990. Geology of the Grand Canyon: A guide and index to published graphic and tabular data (excluding paleontology). *Geological Society of America, Microform Publications 21*, 674 pp. [See pp. 124-213.)

Spamer, Earle E. 1992. Geology of the Grand Canyon: A guide and index to published graphic and tabular data (excluding paleontology). *Geological Society of America, Microform Publications* 22, 125 pp. [See pp. 20-46.)

PART 1. BIBLIOGRAPHICAL PUBLICATIONS APPENDIX. CONTENTS AND ARRANGEMENTS OF EARLIER EDITIONS OF THIS BIBLIOGRAPHY

IMAGE AND AUDIO

25. GENERAL MAPS

Separately published maps, charts, and atlas sheets that include the Grand Canyon or the lower Colorado River region (excluding geologic and special topographic maps)

he Grand Canyon or the lower c maps) Thich have come to my attention are

Contents and Arrangement

of the

There are hundreds of maps that could be listed here, but only those which have come to my attention are included. The catalogues of map dealers include many maps that cover the Southwest; unfortunately, their citations are incomplete and often the illustrations are too small to read pertinent author and publisher data from the map.

Also see entries listed in *Official map publications; a historical sketch, and a bibliographical handbook of current maps and mapping services in the United States, Canada, Latin America, France, Great Britain, Germany, and certain other countries*, by Walter Thiele, under the direction of A. F. Kuhlman (American Library Association, Chicago, 1938, 356 pp.); and *Vegetation maps of North America*, compiled by A. W. Küchler and Jack McCormick (International Bibliography of Vegetation Maps, A. W. Küchler, ed., Volume 1, Anton W. Van Bekhoven, Naarden, 453 pp.).

For Colorado River guides (strip maps), see 10. Colorado River Guides.

26. AUDIO-VISUAL

Audio-visual works — photographic sets, motion pictures, videotapes, and compact disks (CDs) relating to the Grand Canyon or the lower Colorado River

For certain tape speeds, ips = inches per second. Names of producing agencies are used for the indexed field. Playing times are given in minutes: seconds.

See also **5. Vision-Impaired** for recordings produced specifically for the visually impaired. See also **29. Computer Media** for products designed for use on computers.

27. AUDIO ONLY

Audio works — audio tapes, analog recordings, and audio-only compact disks (CDs) relating to the Grand Canyon or the lower Colorado River, and orchestral and other musical scores

"Record" is an analog sound recording, or "phonodisc"; 78 rpm (revolutions per minute) format is on 10-inch plastic disks, 45 rpm format is on 7-inch plastic disks, and 33 1/3 rpm format is on 12-inch plastic disks. For tape speeds, ips = inches per second. Except for certain items especially identified to the artist or to the composer of musical works, names of producing agencies are used in the author field. Playing times are given in minutes: seconds.

See also **5**. **Vision-Impaired** for recordings produced specifically for the visually impaired. See also **27**. **Audio-Visual** for audio-visual materials incorporating Grofé's "Grand Canyon Suite" in its entirety or in selected excerpts.

See also 29. Computer Media for products designed for use on computers.

28. MISCELLANEOUS IMAGERY

Miscellaneous artworks and photographs that are not illustrative material in works of general, historical, literary, or biographical interest, but appear by themselves with or without legend

This part includes only single, extraneous items; for example, a reproduction of a single painting, or folios containing prints only, without accompanying text other than the legend.

PART 1. BIBLIOGRAPHICAL PUBLICATIONS

APPENDIX. CONTENTS AND ARRANGEMENTS OF EARLIER EDITIONS OF THIS BIBLIOGRAPHY

See **2. General** for more complete and critical material on art and photography of the Grand Canyon-Colorado River region.

29. COMPUTER MEDIA

Computer media that include the Grand Canyon or the lower Colorado River

This part includes items that were released only in a computer-readable format, or in both hardcopy format accompanied by computer-readable versions or additional data in computerized format.

See 26. Audio-Visual and 27. Audio Only for audio-visual and audio-only CDs.

OTHER GUIDES

30. REVIEWS

Critical and brief reviews of books, articles, films, and products about the Grand Canyon or lower Colorado River

To browse the reviews by the title of the work being reviewed instead of the review's author, see the separate file, <u>Reviews (By Title)</u>. **[NOTE: This is a text file, not updated since January 2000.]**

This part includes critical reviews at length in scholarly publications, as well as favorable promotional reviews in general-interest publications. Product reviews include software.

31. NEWSPAPER GUIDE

Brief guide to newspaper titles of the Grand Canyon region (and a supplemental list for Yuma, Arizona)

Browse file only. Due to the unconventional format of these informational citations, they are not part of the searchable database.

Newspapers are a valuable resource to the historian. Long-running papers of any town or city are important historical documents, but researchers who bask in the thrill of finding the obscure and unusual anecdote, small-town and out-of-print newspapers are a mine of information.

This list of newspapers is not exhaustive, nor is there any guarantee that all of them have had coverage of events or people of the immediate Grand Canyon or lower Colorado River regions. But within these regions it is likely that newspapers published there have had a higher frequency of canyon- and river-related items than the newspapers of more distant places. This list provides a sampling of newspapers of northern Arizona, southern Nevada, and southern Utah. A special supplement to the Arizona list includes newspapers of that crossroads of the far Southwest, Yuma.

32. MARGINALIA

Items not about the Grand Canyon but having a Grand Canyon venue or otherwise borrowing the name "Grand Canyon"

This part contains citations which are themselves not about the Grand Canyon but refer to the Grand Canyon as a venue; for example, meetings and conferences about subjects other than the canyon held at Grand Canyon. While they do not specifically contain information about the canyon, that they took place there makes them peripherally a part of the history of the canyon.

PART 1. BIBLIOGRAPHICAL PUBLICATIONS APPENDIX. CONTENTS AND ARRANGEMENTS OF EARLIER EDITIONS OF THIS BIBLIOGRAPHY

See **33. "Other" Grand Canyons** for items relating to other geographical features that use the appellation "Grand Canyon".

[NOTE: Parts 33 and 34 have been removed from THE GRAND CANON. Part 34 has been completely removed from the Internet Edition. Part 33 remains temporarily in that online database due to the constraints of making deletions online. -E.E.S.]

33. "OTHER" GRAND CANYONS

Works that refer to other geographic features of the world and elsewhere that use the appellation "Grand Canyon" or make comparisons to the Grand Canyon, and works in which there are metaphorical references to the Grand Canyon

This part lists citations that pertain to other geographic features that include "Grand Canyon" as part of their names; for example, "Grand Canyon of the Yellowstone" or "The Little Grand Canyon". This part also contains: citations of articles that in some way compare the magnitude of other geographic features—on Earth and elsewhere—with the Grand Canyon; cite the Grand Canyon as the superlative chasm of the world; as well as more abstract comparisons, such as "the equatorial Grand Canyon", a concept of global economics. Exception is made here to this bibliography's exclusion of newspaper items; and further, to document the appearance of such items, this part includes such ephemera as advertising flyers, postcards, and some items that we have seen on the Internet, with the realization that the last category is especially ephemeral. For the Internet citations, the date is given for when seen by the compiler. Annotations provide quotations or the context in which the reference to the Grand Canyon appears. This documents all such references and comparisons to the Grand Canyon as have come to the attention of the compiler and contributors. For a published listing, now incomplete, of other known geographic features named "Grand Canyon" and "Colorado River", refer to the article by Corax and Abyssus (1996). The Geographic Names Information System managed by the U.S. Geological Survey is also a useful Internet resource at http://www-nmd.usgs.gov/www/gnis/index.html. The Defense Mapping Agency provides a similar resource for geographic names outside of the United States at <u>http://164.214.2.53/gns/html/index.html</u>.

34. MISCELLANEOUS MANUSCRIPTS

Manuscript materials originally cited in the bibliography or intended for inclusion in the Internet edition; subsequently removed but retained in this part for archival purposes

[Earlier editions of this bibliography included some manuscript resources that should not have been cited. It is beyond the purview of this bibliography to list manuscripts and unique copies of reports. When such were originally added, it was believed that they were of sufficiently unique or special interest to warrant listing them; usually, a notation was appended to indicate the reference from which the citation was obtained; this was intended to be a means by which interested readers could refer back to the original citation to establish the context of the citation. These manuscript materials have been deleted from the formal parts of the bibliography, but they are retained in this part so as not to lose useful (even if not comprehensive) information that had been in previous editions. Citations which lack a cross-reference to *Monograph* 8 are items that were compiled for inclusion in the present edition. In one instance, a copy of an unpublished report appeared in a bookseller's annotated catalogue. For each citation, the part of this Internet edition of the bibliography for which it had been intended is indicated.

END OF APPENDIX TO PART 1 OF BIBLIOGRAPHY